# The shelf-to-basin transport of iron from the Northern U.S West Coast to the Pacific Ocean

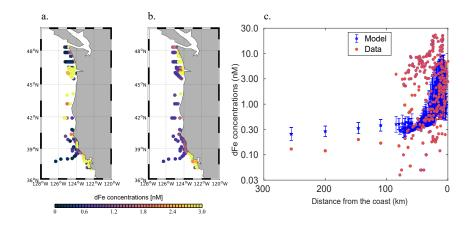
Anh Le-Duy Pham<sup>1</sup>, Pierre Damien<sup>2</sup>, Daniel Edward McCoy<sup>2</sup>, Matthew Mar<sup>3</sup>, Faycal Kessouri<sup>4</sup>, James C. McWilliams<sup>2</sup>, James W Moffett<sup>5</sup>, and Daniele Bianchi<sup>2</sup>

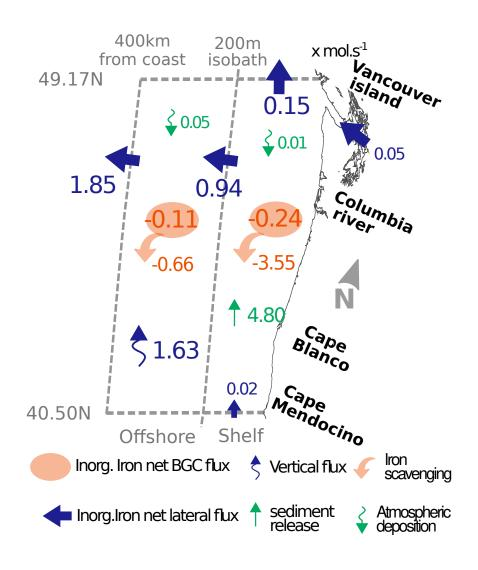
<sup>1</sup>Georgia Institute of Technology <sup>2</sup>University of California Los Angeles <sup>3</sup>University of California, Los Angeles <sup>4</sup>Southern California Coastal Water Research Project <sup>5</sup>University of Southern California

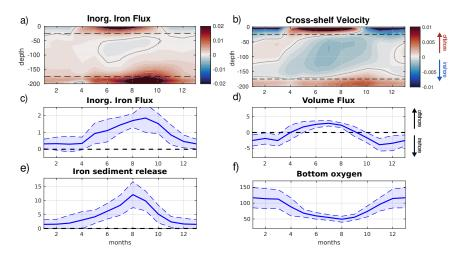
November 8, 2023

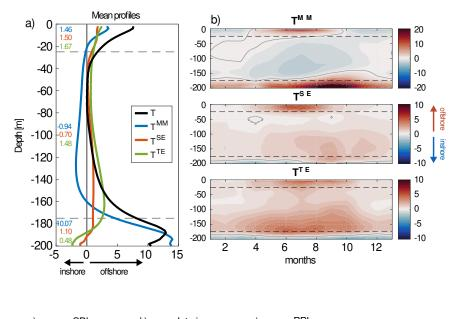
## Abstract

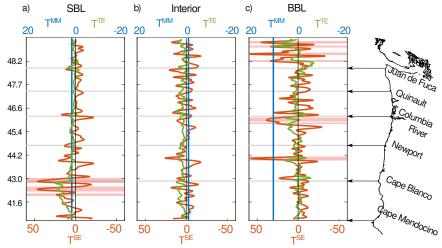
Release of iron (Fe) from continental shelves is a major source of this limiting nutrient for phytoplankton in the open ocean, including productive Eastern Boundary Upwelling Systems. The mechanisms governing the transport and fate of Fe along continental margins remain poorly understood, reflecting interaction of physical and biogeochemical processes that are crudely represented by global ocean biogeochemical models. Here, we use a submesoscale-permitting physical-biogeochemical model to investigate processes governing the delivery of shelf-derived Fe to the open ocean along the northern U.S. West Coast. We find that a significant fraction (20%) of the Fe released by sediments on the shelf is transported offshore, fertilizing the broader Northeast Pacific Ocean. This transport is governed by two main pathways that reflect interaction between the wind-driven ocean circulation and Fe release by low-oxygen sediments: the first in the surface boundary layer during upwelling events; the second in the bottom boundary layer, associated with pervasive interactions of the poleward California Undercurrent with bottom topography. In the water column interior, transient and standing eddies strengthen offshore transport, counteracting the onshore pull of the mean upwelling circulation. Several hot-spots of intense Fe delivery to the open ocean are maintained by standing meanders in the mean current and enhanced by transient eddies and seasonal oxygen depletion. Our results highlight the importance of fine-scale dynamics for the transport of Fe and shelf-derived elements from continental margins to the open ocean, and the need to improve representation of these processes in biogeochemical models used for climate studies.

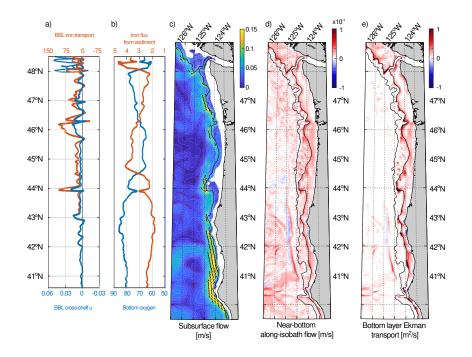












# The shelf-to-basin transport of iron from the Northern U.S West Coast to the Pacific Ocean

Anh Le-Duy Pham<sup>1\*</sup>, Pierre Damien<sup>1\*</sup>, Daniel McCoy<sup>1</sup>, Matthew Mar<sup>1</sup>, Fayçal Kessouri<sup>2</sup>, James C McWilliams<sup>1</sup>, James Moffett<sup>3</sup>, Daniele Bianchi<sup>1</sup>

<sup>1</sup>Department of Atmospheric and Oceanic Sciences, University of California Los Angeles, Los Angeles, CA, USA <sup>2</sup>Southern California Coastal Water Research Project

<sup>3</sup>Department of Biological Sciences, University of Southern California, Los Angeles, CA, USA

# Key Points:

3

4

5 6

8

9

10	•	Shelf-to-basin transport is a major source of iron to the North East Pacific Ocean.
11	•	Half of this transport occurs year-round by downslope Ekman flow in the bottom
12		boundary layer, sustained by the poleward California Undercurrent.
13	•	Regional hot-spots of iron transport are sustained by meanders in the poleward
14		undercurrent and local bottom oxygen depletion

Corresponding author: Anh Le-Duy Pham, anhlpham78@ucla.edu

 $<sup>^{*}\</sup>mathrm{A.L.P.}$  and P.D. contributed equally to this work

Corresponding author: Pierre Damien, pdamien@g.ucla.edu

#### 15 Abstract

Release of iron (Fe) from continental shelves is a major source of this limiting nutrient 16 for phytoplankton in the open ocean, including productive Eastern Boundary Upwelling 17 Systems. The mechanisms governing the transport and fate of Fe along continental mar-18 gins remain poorly understood, reflecting interaction of physical and biogeochemical pro-19 cesses that are crudely represented by global ocean biogeochemical models. Here, we use 20 a submesoscale-permitting physical-biogeochemical model to investigate processes gov-21 erning the delivery of shelf-derived Fe to the open ocean along the northern U.S. West 22 Coast. We find that a significant fraction ( $\sim 20\%$ ) of the Fe released by sediments on the 23 shelf is transported offshore, fertilizing the broader Northeast Pacific Ocean. This trans-24 port is governed by two main pathways that reflect interaction between the wind-driven 25 ocean circulation and Fe release by low-oxygen sediments: the first in the surface bound-26 ary layer during upwelling events; the second in the bottom boundary layer, associated 27 with pervasive interactions of the poleward California Undercurrent with bottom topog-28 raphy. In the water column interior, transient and standing eddies strengthen offshore 29 transport, counteracting the onshore pull of the mean upwelling circulation. Several hot-30 spots of intense Fe delivery to the open ocean are maintained by standing meanders in 31 the mean current and enhanced by transient eddies and seasonal oxygen depletion. Our 32 results highlight the importance of fine-scale dynamics for the transport of Fe and shelf-33 derived elements from continental margins to the open ocean, and the need to improve 34 representation of these processes in biogeochemical models used for climate studies. 35

## <sup>36</sup> Plain Language Summary

Iron is an essential nutrient that supports the life of marine organisms. In the ocean, 37 large quantities of iron are released by sediments found along the continents. However, 38 this iron is not very soluble, and it tends to precipitate back to the sediments close to 39 where it is released. In fact, we still struggle to understand how enough of this iron makes 40 its way to the open ocean, where it fertilizes phytoplankton and sustains fisheries. In this 41 study, we use a sophisticated computer simulation of the ocean currents and chemistry 42 of the Northern U.S. West Coast to study the transport of iron released along the con-43 tinent to the open ocean. This computer simulation is able to reproduce the currents ob-44 served along the coast with high realism, including small swirls, eddies, and meanders 45 that constantly mix coastal waters with open ocean waters. We found that about one-46 fifth of all the iron released by sediments along the coast is transported offshore, where 47 it can sustain the life of marine organisms. This transport from the coast to the open 48 ocean mostly takes place near the surface, reflecting upwelling caused by winds in the 49 summer, and near the bottom, reflecting transport caused by the friction of the poleward 50 California Undercurrent with the seafloor. We also found that episodic swirls, eddies, 51 and meanders reinforce this delivery of iron to the open ocean, in particular along sev-52 eral "hot-spots" of intense transport along the coast. Our results suggest that global com-53 puter simulations used to study how marine ecosystems respond to climate change should 54 improve how they represent small-scale currents and their effects on the cycle of iron, 55 in particular along the ocean's coastlines. 56

## 57 **1 Introduction**

The micronutrient iron (Fe) limits primary production in about half of the world's oceans, regulating past and future changes in marine ecosystems and the global carbon cycle (C. M. Moore et al., 2013; Boyd & Ellwood, 2010; Tagliabue et al., 2017). The mechanisms controlling the oceanic Fe cycle have been studied extensively. However, because of complex interactions between external sources and internal cycling processes that are still poorly constrained, our ability to model the Fe cycle remains limited, hindering projections of future oceanic productivity and ecosystem change (Tagliabue et al., 2016, 2017).

Major sources of Fe in the ocean include atmospheric deposition (Duce & Tindale, 65 1991; Jickells et al., 2005), benthic release from continental shelves (Elrod et al., 2004; 66 Johnson et al., 1999), hydrothermal vents (Fitzsimmons et al., 2014; Resing et al., 2015; 67 Tagliabue et al., 2010), sea-ice melting (Person et al., 2021), and river runoff (Vieira et 68 al., 2020; Krachler & Krachler, 2021). Once in the ocean, Fe exists mostly as the poorly-69 soluble ferric Fe, which quickly precipitates or is rapidly scavenged onto marine parti-70 cles (X. Liu & Millero, 2002; Tagliabue et al., 2019; Honeyman et al., 1988). Fe can be 71 protected from removal by forming complexes with organic ligands produced by a myr-72 iad of biological processes (Moffett & Boiteau, 2024; van den Berg, 1995; Buck et al., 2010). 73 Fe sources, sinks, and protection mechanisms are not fully understood and constrained 74 by in situ measurements and ocean biogeochemical models (Tagliabue et al., 2016, 2017). 75

Among major sources of Fe to the ocean, the release from continental shelves and 76 slope sediments has received particular attention (Dinniman et al., 2020; St-Laurent et 77 al., 2019, 2017; Elrod et al., 2004; Johnson et al., 1999), especially in Eastern Bound-78 ary Upwelling System (EBUS), where Fe often limits primary production (Biller et al., 79 2013; Messié & Chavez, 2015; Till et al., 2019; Hogle et al., 2018) despite significant ben-80 thic fluxes (Elrod et al., 2004; Severmann et al., 2010; Dale et al., 2015). In EBUS, low 81 concentrations of dissolved oxygen  $(O_2)$  in bottom waters and high rates of organic mat-82 ter deposition enhance Fe release from the sediments (Severmann et al., 2010; Conway 83 & John, 2014; Dale et al., 2015; Lam et al., 2020). Benthic Fe sources can exceed Fe de-84 livery by atmospheric deposition and rivers (Deutsch et al., 2021; Robinson et al., 2022). 85 supporting the high primary production observed in EBUS (Johnson et al., 1999; Elrod 86 et al., 2004; Messié & Chavez, 2015). Benthic Fe that escapes phytoplankton uptake and 87 scavenging on the shelf can be transported to the open ocean by subsurface currents (Siedlecki 88 et al., 2012). In the presence of upwelling and vertical mixing, this Fe can fertilize phy-89 toplankton in remote ocean regions, linking the cycles of carbon,  $O_2$ , and Fe (Johnson 90 et al., 1999; Rapp et al., 2020; Wallmann et al., 2022). 91

Despite intense release from EBUS margins, it is unclear how much Fe reaches the open ocean (Scholz et al., 2016; Lam et al., 2020). Global modeling studies suggest that most benthic Fe is quickly removed by scavenging close to where it is released, restricting its impact to coastal waters (J. K. Moore & Braucher, 2008; J. K. Moore et al., 2004). In contrast, *in situ* measurements and satellite observations indicate that Fe originating from continental margins can influence primary production hundreds to thousands of kilometers offshore (Elrod et al., 2004; Lam et al., 2006; J. K. Moore & Abbott, 2000).

The export of sediment-derived Fe to the open ocean, here referred to as the shelf-99 to-basin transport, occurs by a variety of physical processes, including upwelling and ver-100 tical mixing, Ekman transport in the surface and bottom boundary layers (SBL and BBL 101 respectively), and eddies (Fiechter & Moore, 2012; Keith Johnson et al., 2005; Lam et 102 al., 2020; Tagliabue, Sallee, et al., 2014; Conway et al., 2018). These circulation patterns 103 are not adequately represented in global ocean Fe models (Tagliabue et al., 2016) because 104 of their coarse resolution, which limits their ability to capture fine scale currents in the 105 regions where most benthic Fe release and transport occur. These include shallow and 106 narrow shelves, where submesoscale processes dominate (McWilliams, 2016; Dauhajre 107 et al., 2017), but also the transition between continental margins and the open-ocean. 108 109 In this region, transport reflects mesoscale processes such as meanders in the prevailing currents, eddies, and zonal jets (Conway et al., 2018; Uchida et al., 2020; Cravatte et al., 110 2017), and finer-scale currents, such as submesoscale coherent vortices (McWilliams, 1985). 111 These subsurface coherent eddies are pervasive along EBUS (McCoy et al., 2020), includ-112 ing the California Current System (Pelland et al., 2013), where they form by instabil-113 ity of the poleward Undercurrent (Molemaker et al., 2015) and cause offshore transport 114 of biogeochemical tracers (Frenger et al., 2018). By trapping BBL waters, subsurface co-115 herent eddies likely provide an efficient Fe delivery pathway from continental margins 116 to the ocean interior. Given the importance of mesoscale and submesoscale currents, the 117

role of the shelf-to-basin transport is likely underestimated in current global biogeochemical models.

The seminal study by Siedlecki et al. (2012) provided an expanded picture of the 120 processes that ultimately deliver Fe to the open ocean in EBUS. By using an idealized 121 numerical model of the California Current, they showed that, on average, Fe accumu-122 lating in the BBL during upwelling periods is transported to the ocean interior when wind 123 reverses to downwelling-favorable conditions. During wind reversals, thickening of BBL 124 waters, favored by intense vertical shear, generates a Fe-rich plume that detaches from 125 the upper continental slope and delivers Fe to the open ocean via isopycnal transport. 126 The study indicated that, depending on the frequency of wind reversals, between 10 and 127 50% of sediment-derived Fe could be delivered offshore, with the remaining part primar-128 ily consumed on the shelf by biological activity. A stronger and shallower poleward Un-129 dercurrent would further increase the fraction of Fe exported off the shelf. However, the 130 study was idealized in nature, and not designed to reproduce realistic Fe concentrations 131 and their long-term distribution under competing physical-biogeochemical dynamics. 132

Here, we build on this work to examine the fate of benthic Fe in a realistic, sub-133 mesoscale permitting simulation of the U.S. West Coast circulation and biogeochemistry 134 (Kessouri et al., 2020; Damien et al., 2023). We use the model to elucidate the seasonal 135 balances behind the shelf-to-basin Fe transport and its variability along the Northeast 136 Pacific continental margin, with particular focus on interactions between sedimentary 137 Fe release and bottom  $O_2$  and the frictional dynamics of the California Undercurrent un-138 der realistic topography, wind, and fine-scale circulation patterns. While we focus on the 139 well-studied California Current system, our findings shed light on dynamics that are likely 140 to occur in other EBUS and, more broadly, along continental shelves and slopes, with 141 the potential to inform global models of Fe and other trace elements (Conway et al., 2018; 142 Jersild et al., 2021; St-Laurent et al., 2017). 143

The rest of the paper is organized as follows. In Section 2, we describe the model configuration, Fe budget analysis, and framework to identify Fe transport processes and contribution of eddies. In Section 3, we evaluate the model against observations and discuss the Fe balance and transport rates along the northern U.S. West Coast. In Section 4, we discuss the implications of these results for the global Fe cycle and conclude the paper.

## 150 2 Methods

151

### 2.1 The Regional Oceanic Modeling System (ROMS)

We use a well-established physical-biogeochemical model of the California Current 152 system (Deutsch et al., 2021; Renault et al., 2021; Damien et al., 2023). The physical 153 component consists of the Regional Ocean Modeling System, ROMS (Shchepetkin & McWilliams, 154 2005; Shchepetkin, 2015), a primitive-equation, hydrostatic, topography-following (i.e., 155  $\sigma$  coordinate) ocean model. We focus on a Northern U.S. West Coast configuration ex-156 tending from  $36.8^{\circ}$ N to  $49.8^{\circ}$ N and  $112.5^{\circ}$ W to  $144.7^{\circ}$ W. The grid is composed of 630 157  $\times$  1,340 cells with a horizontal resolution of approximately 1 km and 60 terrain-following 158 vertical levels (Damien et al., 2023). This horizontal grid spacing resolves the narrow to-159 pography of the shelf in this region, which rarely exceeds a width of 20 km. The model 160 grid is stretched in the vertical to provide higher resolution near the surface and the seafloor, 161 and better capture boundary layer dynamics. On the shelf (depth shallower than 200 162 m), the vertical grid includes at least 13 grid points in the upper 25 m of the water col-163 umn and 6 in the deeper 25 m. The high resolution is essential to resolve mesoscale and 164 submesoscale variability (Capet et al., 2008; Kessouri et al., 2020), the intensified wind-165 driven overturning circulation on the continental shelf (Damien et al., 2023), and the re-166 sulting cross-shore exchange of nutrients and Fe. The model is run for the 1997-2017 pe-167

riod, using a time step of 150 s, and initial and boundary conditions from a "parent" configuration at 4 km resolution (Deutsch et al., 2021). The numerical setup does not include tidal forcings. Model output is saved as daily averages for tracers and monthly averages for physical and biogeochemical fluxes. A detailed discussion of the model configuration, setup, forcings, and initialization is presented in previous publications (Deutsch et al., 2021; Renault et al., 2021; Kessouri et al., 2020; Damien et al., 2023).

174

## 2.2 The Biogeochemical Elemental Cycling (BEC) ecosystem model

ROMS is coupled online to the Biogeochemical Elemental Cycling model, BEC (J. K. Moore & Braucher, 2008; J. K. Moore et al., 2004). BEC represents the cycles of nutrients (including Fe), O<sub>2</sub>, carbon, alkalinity, and organic matter as driven by three phytoplankton and one zooplankton functional groups (J. K. Moore & Braucher, 2008; J. K. Moore
et al., 2004; Deutsch et al., 2021). Remineralization of sinking organic matter is parameterized according to the mineral ballast model of Armstrong et al. (2001). Air-sea fluxes
of O<sub>2</sub> and carbon dioxide are based on the gas-exchange model of Wanninkhof (1992).

The Fe cycle in BEC includes four separate pools: dissolved inorganic Fe (dFe), Fe 182 scavenged onto sinking particles, including lithogenic minerals from dust deposition, and 183 Fe associated with organic matter pools. Only the dFe and organically bound Fe pools 184 are modeled as state variables (J. K. Moore & Braucher, 2008; J. K. Moore et al., 2004). 185 For the dFe pool, four processes are considered: atmospheric deposition, biological up-186 take and remineralization, scavenging by sinking particles, and release by sediments. At-187 mospheric Fe deposition is based on the dust climatology of Mahowald et al. (2005). The 188 model does not include river sources for Fe, except through the Juan De Fuca Strait. While 189 river inputs are important in the northern California Current (Wetz et al., 2006; Chase 190 et al., 2007), prior work suggests that benchic sources are likely dominant in this region 191 (Deutsch et al., 2021; Severmann et al., 2010). 192

Release of Fe from the sediment follows the  $O_2$ -dependent parameterization by Deutsch et al. (2021), obtained by a fit to a compilation of benchic flux chamber measurements in the California margin (Severmann et al., 2010):

$$\log_{10}\Phi(Fe) = 2.5 - 0.0165 \cdot O_2,\tag{1}$$

where  $O_2$  is in mmol m<sup>-3</sup> and the benthic Fe flux  $\Phi(Fe)$  in  $\mu$ mol m<sup>-2</sup> d<sup>-1</sup> (Deutsch et al., 2021). We find this parameterization adequate to capture the observed range of benthic Fe fluxes and their seasonal and alongshore variability (Severmann et al., 2010).

Additional details on the BEC configuration, forcings, coupling with ROMS, and validation of the model solution are presented in Deutsch et al. (2021). A discussion of the wind-driven shelf circulation and biogeochemistry is presented in Damien et al. (2023). In the following, we further evaluate the solution against available measurements of dissolved Fe concentrations along the Northern U.S. West Coast (Section 2.3)

201

## 2.3 Dissolved Fe measurements along the Northern U.S. West Coast

We compiled a dataset of dFe measurements from Baja California to Vancouver 202 Island from 23 published studies between 1987 and 2022, resulting in approximately 4,068 203 individual dFe measurements (Johnson et al., 2003; King & Barbeau, 2011; Hogle et al., 204 2018; Bundy et al., 2016). A list of the studies and references is presented in Supplemen-205 tary Table 1. These include a global compilation (Tagliabue et al., 2016), cruises from 206 regional observational programs (Hogle et al., 2018; King & Barbeau, 2007; Johnson et 207 al., 2003; Bundy et al., 2016), and independent studies (Biller & Bruland, 2013; Boiteau 208 et al., 2019; Chappell et al., 2019; Chase et al., 2002, 2005; Till et al., 2019; Firme et al., 209 2003; John et al., 2012; Hawco et al., 2021; Bundy et al., 2014, 2015). 210

For this compilation, we define dFe as the sum of both the truly dissolved Fe and 211 the dissolvable Fe, based on the definitions used in the original references. Different stud-212 ies used varying filter sizes to characterize the dissolved and dissolvable Fe pools, with 213  $0.2 \ \mu m$ ,  $0.4 \ \mu m$ , and  $0.45 \ \mu m$  as the most common. Measurement methods also vary be-214 tween studies. In general, measurements were taken with bottles, pump system, and/or 215 by surface tows. In some cases, samples were acidified for short periods of time before 216 analysis. Despite variability in sampling approaches, we find a good agreement between 217 different sets of observations and consider the merged dataset as representative of the 218 dFe distribution in the California Current. The final compilation includes observations 219 from 1980 to 2021, with most of the data between 1997 and 2015 and in the upper 100 220 m of the water column. 221

222

## 2.4 Model Analysis and Diagnostics

#### 223

## 2.4.1 Dissolved Fe Budget Analysis

To investigate the fate of the shelf-derived Fe, we analyze the balance between trans-224 port fluxes and biogeochemical sources and sinks based on the model conservation equa-225 tion for dFe, i.e., the model dFe budget. We use output from a 9-year period from 2008-226 2016, spanning the region from Cape Mendocino to Vancouver Island. We focus on this 227 region because it encompasses the Washington and Oregon continental shelves, where 228 strong bottom water hypoxia occurs, leading to high benthic Fe release fluxes from low-229  $O_2$  sediments. The dFe budget includes external sources from atmospheric deposition 230 and benthic inputs, biological cycling processes consisting of uptake by phytoplankton 231 and remineralization and recycling, scavenging and burial in the sediment, and physi-232 cal transport by currents and vertical mixing. We calculate biogeochemical rates and phys-233 ical fluxes online in the model at each time step and average them in time to construct 234 monthly climatologies. The budget of all tracers is closed to numerical precision and scaled 235 up from individual grid cells to three-dimensional regions by numerical integration. 236

#### 237

## 2.4.2 Eddy Decomposition of the Shelf-to-Basin Fe Transport

We define the shelf-to-basin transport as the advective flux of dissolved Fe across a vertical surface that intersects the 200 m depth isobath, here taken as the boundary between the shelf and the open ocean (Laruelle et al., 2013), using the approach by Damien et al. (2023), which naturally incorporates variations in the topography of the western U.S. coastline. Accordingly, Fe transport is calculated as:

$$T = u \cdot Fe,\tag{2}$$

where Fe is the dFe concentration, and u the cross-shelf horizontal current.

To elucidate the mechanisms responsible for the delivery of Fe from the shelf to the 244 open ocean, we decompose the cross-shelf Fe transport T into contributions from the large-245 scale mean cross-shelf current, standing eddies and meanders, and transient eddies. The 246 large-scale mean transport includes seasonal upwelling and Ekman transport in the SBL 247 and BBL that occur broadly along the coast. Standing eddies and meanders represent 248 circulation patterns that are relatively persistent in time but cause meridional variabil-249 ity along the coast and support localized hot-spots of shelf-to-basin exchange. In con-250 trast, transient eddies represent the contribution of time-varying flow driven by high-frequency 251 fluctuations in winds and instabilities in the mesoscale and submesoscale circulation. 252

<sup>253</sup> We quantify these components by following the transport decomposition by Lee <sup>254</sup> and Coward (2003). This approach involves two low-pass filters, one in time and one in <sup>255</sup> space. Accordingly, an arbitrary model variable X can be decomposed into time mean <sup>256</sup> and fluctuating components as:

$$X = \overline{X} + X',\tag{3}$$

where  $\overline{X} = \frac{1}{\tau} \int_{t-\frac{\tau}{2}}^{t+\frac{\tau}{2}} X \, dt$ , with  $\tau = 1$  month. Here,  $\overline{X}$  is the monthly climatological mean of the variable and  $X' = X - \overline{X}$  is the transient eddy fluctuations on time scales shorter than a month.

Similarly, X can be decomposed into an alongshore mean plus a spatial variation around this mean as:

$$X = [X] + X^*, \tag{4}$$

where  $[X] = \frac{1}{L} \int_0^L X \, dL$ , with L is the length of the shelf along the U.S. West Coast. Here, [X] is the alongshore mean of the variable along the 200 m isobath and  $X^* = X - [X]$  is the alongshore fluctuations.

By applying the spatial and temporal filters to the cross-shelf Fe flux,  $T = u \cdot Fe$ , the mean Fe transport across the shelf break can be expressed as:

$$[\overline{T}] = [\overline{u F e}] = [\overline{u}][\overline{F e}] + [\overline{u}^* \overline{F e}^*] + [\overline{u'}][\overline{F e'}] + [\overline{u'^* F e'^*}],$$
(5)

#### where the full derivation is shown in Appendix A. We further set:

$$[\overline{T^{MM}}] = [\overline{u}][\overline{Fe}],\tag{6}$$

$$[\overline{T^{SE}}] = [\overline{u}^* \overline{Fe}^*], \tag{7}$$

$$[\overline{T^{TE}}] = \overline{[u'][Fe']} + [\overline{u'^* Fe'^*}] = [\overline{u' Fe'}].$$
(8)

Here,  $[\overline{T^{MM}}]$  is the cross-shelf Fe transport driven by the climatological mean cir-268 culation and Fe distribution,  $[\overline{T^{SE}}]$  is the cross-shelf transport driven by meanders and 269 standing eddies that cross the shelf break, and  $[\overline{T^{TE}}]$  is the cross-shelf transport driven 270 by transient eddies. Note that all quantities in Equations (5)-(8) represent temporal and 271 alongshore averages. Furthermore, to facilitate the interpretation of transient terms, we 272 combine the contribution of time-dependent, coast-wide fluctuations ([u'][Fe']) with tran-273 sient fluctuations that also vary in the alongshore direction  $([\overline{u'^*Fe'^*}])$ . As such, both 274  $\overline{[T^{SE}]}$  and  $\overline{[T^{TE}]}$  arise from correlations between u and Fe, solely in space for the for-275 mer and in time for the latter. To simplify the notation in the rest of the paper, we drop 276 the averaging operators (i.e., the square brackets and over-bars) and refer to the aver-277 aged transport terms in Equations (6)–(8) as  $T^{MM}$  (mean transport),  $T^{SE}$  (standing 278 eddies), and  $T^{TE}$  (transient eddies), respectively, unless specified otherwise. We estimate 279 these quantities from model output, following the approach detailed in Appendix A. 280

#### 281 3 Results

282

## 3.1 Evaluation of the model, with a focus on dissolved Fe

An extensive validation of the model against *in-situ* and remote sensing data, based on the "parent" 4-km U.S. West Coast simulation, is presented in Deutsch et al. (2021) Figure 1. Observed and modeled dissolved iron (dFe, nM) in the upper 100 m depth. (a) Observations from a U.S. West Coast Fe data compilation (see Section 2.3). (b) Annual mean average dFe concentrations from the model, sampled at the same location as for observations. (c) Observed vs. modeled dissolved Fe concentrations at the ocean surface as a function of the distance from the coast line. Model output is sampled at the same locations and months as for observations. Error bars around the blue-dot points show the standard deviation of the model results.

and Renault et al. (2021), showing good agreement for both hydrographic and dynamical properties. A further assessment of the characteristics and dynamics of the California Undercurrent is presented in Chen et al. (2021). The 1-km resolution simulations discussed here are broadly similar to the "parent" simulation; in the Supplementary Information we provide an additional validation for physical and biogeochemical properties that directly influence the shelf-to-basin Fe transport: dissolved O<sub>2</sub> patterns (Figure S2 and S3) and the California Undercurrent (Figure S4).

Overall, the model spatial patterns and seasonal variability for dissolved O<sub>2</sub> con-292 centrations fall within the range of the observations (Figure S2 and Figure S3). The Un-293 dercurrent flows faster in the southern part of the domain (in particular, south of Heceta Banks, Supplementary Figure S4) and flows nearly continuously along the coast, as 295 suggested by observations (Pierce et al., 2000). We also note a significant seasonal vari-296 ability, with shoaling and strengthening of the Undercurrent through the Fall and Win-297 ter (Thomson & Krassovski, 2010) (Supplementary Figure S5). In the following, we fur-298 ther provide an in-depth evaluation of the model dFe against the new U.S. West Coast 299 dFe compilation. 300

In general, the model captures the magnitude and spatial variability of observed Fe (Figure 1). Along the coast, both model and observations show high dFe concentrations in the upper ocean, reflecting intense benthic release from the shallow bathymetry. In the open ocean, dFe concentrations are low in both model and observations, reflecting limited external Fe inputs, sustained biological uptake, and scavenging. Away from the coast, model dFe concentrations are low at the surface ( $\sim 0.3 \text{ nM}$ ) because of biological uptake, and gradually increase in subsurface waters following remineralization (> 1nM).

Compared to observations, the model underestimates the sharp gradient and vari-309 ability in dFe between coastal and open ocean waters (Figure 1c). Along the shelf, ob-310 served dFe values vary between 0.03 and 30 nM, while model dFe values show a some-311 what reduced range between 0.2 and 10 nM. In the open ocean, the model tends to over-312 estimate dFe concentrations, while it struggles to capture extremely low dFe in shallow 313 layers, producing a more uniform dFe distribution than observed. This bias is likely caused 314 by the model Fe scavenging scheme, which represents Fe protection by organic ligands 315 with a uniform ligand concentration of around 0.6 nM, a common assumption for ocean 316 biogeochemical models (Tagliabue et al., 2016). 317

While low compared to typical values for macro-nutrients, the correlation coeffi-318 cient between modeled and observed dFe (R = 0.25) is in the upper range of global ocean 319 biogeochemical models (Tagliabue et al., 2016), which can show correlation coefficients 320 as low as 0.10 or even negative, reflecting limited ability to capture the complexity of 321 Fe cycling. Comparing to global models, our high-resolution regional model produces more 322 realistic cross-shore gradient in dFe, despite somewhat underestimating the range of ob-323 servations (Figure 1c). Multiple reasons are likely behind this bias — including simpli-324 fications in the Fe protection and scavenging schemes. We also note that comparison of 325

Figure 2. Schematic of the balance between physical transport and biogeochemical processes for dissolved Fe (dFe) along the Northern U.S. West Coast. The balance reflects an average over the 9-year period from 2008-2016. Biogeochemical sources and sinks and transport rates of dissolved Fe are integrated over the shelf region (defined by the 200 m isobath) and the open-ocean region (up to a distance of 400 km from the coast, between the surface and 200 m depth). Green arrows show external sources of dFe (atmospheric deposition and benthic release); blue arrows show horizontal and vertical physical transport; and red circles show net biogeochemical transformation rates, i.e., the sum of uptake by phytoplankton, and release by remineralization. Removal by scavenging, which ultimately transports Fe to the sediment as sinking particles, is indicated by a red arrow. Units are mol  $s^{-1}$ . The integrated cross-shore transport of dFe is 0.94 mol  $s^{-1}$ .

climatological model values vs. instantaneous measurements is likely to underestimate
 the range captured by observations, which are taken at different times of the year, and
 are affected by eddies and other sources of variability.

#### 329

#### 3.2 Fate of sediment-derived Fe

Analysis of the model Fe budget shows that benchic release is the dominant source 330 of Fe along the Northern U.S. West Coast (Figure S1). On the shelf, 97% of external Fe 331 inputs is from the sediment. Benchic release is then the dominant source of dFe (4.80 332 mol s<sup>-1</sup> vs. 0.01 mol s<sup>-1</sup> from atmospheric deposition), the majority of which (3.79 mol 333  $s^{-1}$ ) is retained on the shelf by a combination of biological uptake, scavenging, and trans-334 port to the sediment by sinking particles. Scavenging onto particles removes the major-335 ity of Fe inputs (74%), consistently with global model results (J. K. Moore & Braucher, 336 2008) (Figure S1). 337

Our results update the picture presented in Siedlecki et al. (2012), which suggested a dominant role for biological uptake in consuming benthic-derived dFe ( $\sim$ 80%), and limited scavenging ( $\sim$ 0.05%) on the shelf. These differences reflect the increased realism and complexity of Fe biogeochemistry — in particular scavenging — in our model (J. K. Moore et al., 2004).

Analysis of the dFe balance over the shelf and open ocean (up to a distance of 400 343 km from the coast) (Figure 2) shows that the shelf-to-basin transport is one of the two 344 major inputs of dFe to the open ocean (0.94 mol  $s^{-1}$ ), second only to vertical supply (1.63 345 mol  $s^{-1}$ ), despite the narrow surface area of the shelf compared to the open-ocean. The 346 cross-shelf flux represents 36% of the total dFe input to the surface open ocean, far ex-347 ceeding dust deposition (0.05 mol  $s^{-1}$ ). It is also larger than the net biological uptake 348 offshore  $(0.77 \text{ mol s}^{-1})$ , suggesting that the continental shelf is a source of Fe to the broader 349 Northeast Pacific. 350

351

#### 3.3 The shelf-to-basin transport of Fe

352

## 3.3.1 Structure and drivers of the shelf-to-basin Fe transport

Two pathways dominate Fe transport from the shelf to the open ocean: the first in the SBL and the second in the BBL (Figure 3a). These pathways are the result of the wind-driven overturning circulation that develops on the continental shelf (Figure 3b) (Damien et al., 2023). The patterns and seasonal variability of this cross-shelf overturning show a complex three-dimensional structure (Figure S5) that is influenced both by variations in surface winds and by interactions between the poleward California Undercurrent (Figure S4) and bottom topography. Figure 3. Seasonal cycle of the processes governing the transport of dissolved Fe from the shelf to the open ocean. (a) Climatological cross-shore Fe transport  $(10^{-6} \text{ mol m}^{-2}\text{s}^{-1})$  as a function of depth and time, averaged along the 200 m isobath. This transport flux is calculated as  $[\overline{T}] = [\overline{uFe}]$ , following the approach discussed in Section 2.4.2. Positive values (red colors) show transport directed offshore; negative values (blue colors) show transport directed inshore. (b) Same as (a) but for the cross-shore current velocity (m s<sup>-1</sup>). (c) Climatological cross-shore Fe transport (mol s<sup>-1</sup>) integrated by depth and distance along the 200 m isobath. (d) Climatological cross-shore volume transport ( $10^5 m^3 \text{s}^{-1}$ ). (e) Climatological benthic Fe flux (mol s<sup>-1</sup>) integrated over the continental shelf. (f) Bottom O<sub>2</sub> concentration (mmol  $m^{-3}$ ) averaged over the continental shelf. Positive values in (c) and (d) show transport directed offshore.

In the SBL, the seasonal cross-shelf overturning consists of offshore transport dur-360 ing upwelling and inshore transport during downwelling and relaxation events, balanced 361 by currents with opposite directions in the water column interior (Figure S5). In con-362 trast, the mean circulation is directed offshore year-round in the BBL. This can be at-363 tributed to the frictional dynamics of the California Undercurrent, which, despite a shoal-364 ing and intensification in the fall (Chen et al., 2021), continuously moves waters poleward through the year (Figures S4 and S5). Transport in the BBL emerges as a down-366 hill flow with both offshore and downward components, which peaks in magnitude over 367 the outer shelf. Notably, the magnitude of the California Undercurrent and of the down-368 hill flow in the BBL are strongly correlated, especially at the location of the 200 m iso-369 bath, reflecting their dynamical connection. 370

Despite the good correlation between the cross-shore Fe flux (Figure 3a) and the 371 cross-shelf currents (Figure 3b), notable differences between the water volume and Fe 372 transport are observed, mainly in the water column interior outside the boundary lay-373 ers. While the SBL Fe transport pathway is active mostly during the upwelling season 374 from spring to summer, reversing sign in winter, the BBL pathway is active throughout 375 the year, although it is intensified in the wake of upwelling events (August to October, 376 Figure 3a). Relative to the two boundary layers, the mean Fe transport in the water col-377 umn interior remains small, and mostly directed offshore, in contrast with the mean vol-378 ume transport (Figure 3b). 379

Our results also suggest that intense dFe export follows upwelling events, but the 380 BBL pathway is active year-round on the continental shelf and upper slope, driven by 381 the persistent downhill tilt of the bottom current (Chen et al., 2021; Damien et al., 2023). 382 As discussed further in Section 3.3.3, this finding is also consistent with the results of 383 Siedlecki et al. (2012), which suggest that when the wind relaxes and reverses after upwelling events, the Fe-laden BBL is mixed into the water column and transported off-385 shore along isopycnals. Integrated along the shelf break, using an average thickness for 386 both boundary layers of 25 m, we find that 19% of the cross-shore Fe flux takes place 387 in the SBL (0.18 mol  $s^{-1}$ ) and 46% (0.43 mol  $s^{-1}$ ) in the BBL. 388

Vigorous cross-shore Fe transport takes place during the entire upwelling season. 389 However, the peak Fe transport is observed in September (Figure 3c), a two-month lag 390 from the peak in the cross-shore volume transport (Figure 3d) and one-month lag from 391 the peak in the benthic dFe release associated with a minimum in bottom  $O_2$  concen-392 trations on the shelf (Figure 3e,f). More generally, the seasonal cycle of the shelf-to-basin 393 Fe transport arises from the interaction between the volume transport flux (Figure 3b), 394 benthic dFe release (Figure 3e), and bottom O<sub>2</sub> concentrations (Figure 3f). In partic-395 ular, bottom  $O_2$  concentrations on the continental shelf dictate the magnitude of the ben-396

Figure 4. Role of mean circulation and eddies for the shelf-to-basin Fe transport. (a) The total cross-shelf Fe flux (T, black) is decomposed into mean  $(T^{MM}, \text{blue})$ , standing eddy  $(T^{SE}, \text{red})$ , and transient eddy  $(T^{TE}, \text{green})$  components. All fluxes have been averaged over time and along the 200 m isobath. Section 2.4.2, Equations 5-8 provide definitions for the different flux terms, with further details in Appendix A. Positive values indicate transport directed offshore, and negative values transport directed inshore. Units for all fluxes are  $10^{-9}$  mol m<sup>-2</sup>s<sup>-1</sup>. The average value of the different components within the surface boundary layer (SBL, top), interior (center), and bottom boundary layer (BBL, bottom) are annotated on the figure. (b) Seasonal cycle of the different components of the cross-shore Fe flux averaged along the 200 m isobath  $(10^{-9} \text{ mol m}^{-2}\text{s}^{-1})$ :  $T^{MM}$  (upper panel),  $T^{SE}$  (middle panel), and  $T^{TE}$  (lower panel).

Figure 5. Alongshore variability and hot-spots in the shelf-to-basin Fe transport. Vertically and time-averaged cross-shelf Fe transport (a) over the surface boundary layer (SBL, 0-25 m depth), (b) the water column interior (25-175 m depth), and (c) the bottom boundary layer (BBL, 175-200 m depth). The total cross-shelf Fe flux is decomposed into its monthly mean  $(T^{MM}, \text{blue})$ , standing eddy  $(T^{SE}, \text{ red})$ , and transient eddy  $(T^{TE}, \text{ green})$  components. Note that, in this figure, to visualize the alongshore variability of the eddy components, the alongshore averaging filter is not applied. More precisely,  $\overline{T^{MM}}$ ,  $\overline{T^{SE}}$ , and  $\overline{T^{TE}}$  are shown. Units for all fluxes are  $10^{-9}$  mol m<sup>-2</sup> s<sup>-1</sup>. Positive values indicate offshore transport; negative values inshore transport. The shaded red boxes highlight hot-spots of cross-shore Fe transport (here defined as total Fe flux larger than  $30 \cdot 10^{-9}$  mol m<sup>-2</sup> s<sup>-1</sup>). In all panels, the thin vertical black line show zero fluxes.

thic dFe release, which in combination with the magnitude and timing of the volume transport flux, shape the seasonal cycle of the shelf-to-basin Fe transport.

399 400

## 3.3.2 Contribution of transient and standing eddies to the variability of the shelf-to-basin Fe transport

Additional differences between the mean Fe and volume transports, in particular 401 in the water column interior, can be attributed to the role of transient and standing ed-402 dies. A decomposition of the cross-shore Fe transport (Figure 3a) into different compo-403 nents reflecting respectively the large-scale mean circulation  $(T^{MM})$ , standing eddies and meanders  $(T^{SE})$ , and transient eddies  $(T^{TE})$  reveals a substantial influence of fine-scale 405 circulation on the exchange of Fe from the shelf to the open ocean (Figure 4a). As a 406 whole, standing and transient eddies intensify the mean offshore Fe transport at the sur-407 face, and oppose it near the bottom. Notably, eddies also oppose the mean Fe transport in the water column interior, where their combined effect — always directed offshore 409 overcomes the net inshore transport by the mean circulation, resulting in a net Fe ex-410 port from the shelf to the open ocean. 411

In the SBL (0-25 m), the eddy terms  $T^{TE}$  and  $T^{SE}$  are positive, and, when com-412 bined, larger than  $T^{MM}$ . Each contributes to about one-third of the total SBL Fe trans-413 port (Figure 4a). In contrast,  $T^{MM}$  dominates the Fe transport in the BBL (approx-414 imately 175-200 m depth), where  $T^{SE}$  and  $T^{TE}$  are nearly one order of magnitude smaller. 415 However, the direction of eddy transport terms changes between the upper part of the 416 BBL, where they are directed offshore, and the lower part, where they are directed in-417 shore, and thus oppose  $T^{MM}$ . In the upper BBL, both  $T^{SE}$  and  $T^{TE}$  represent a sub-418 stantial contribution to the total Fe flux from the shelf to the open ocean ( $\sim 50\%$ ). In 419 contrast, in the lower BBL, they reduce the offshore Fe transport by  $\sim 30\%$ . Away from 420

the boundary layers,  $T^{SE}$  and  $T^{TE}$  oppose the  $T^{MM}$ , resulting in a weakly positive offshore transport of Fe in the water column interior.

The mean and eddy components of the cross-shore Fe transport show significant 423 temporal variability following the seasonal cycle of upwelling. This seasonal variability 424 is more pronounced in the boundary layers, in particular for the mean component  $T^{MM}$ 425 (Figure 4b), which shows reversals in direction similar to the volume transport (Figure 3b). 426 In contrast, eddy components are generally weakly enhanced during upwelling (Figure 4c-427 d). The nearly year-round activity of the  $T^{MM}$  and  $T^{SE}$  in the BBL can be attributed 428 to the downslope tilt of the California Undercurrent (Chen et al., 2021; Damien et al., 429 2023). In addition, the intensification of the offshore BBL flow from August to October 430 coincides with the seasonal intensification of the California Undercurrent (Chen et al., 431 2021; Thomson & Krassovski, 2010). 432

A coast-wide analysis of the cross-shore Fe flux (Figure 5) reveals the presence of 433 significant local hot-spots of cross-shelf Fe exchange, in particular near the surface and 434 the bottom. These hot-spots, shown by local maxima in  $T^{SE}$ , are mainly driven by lo-435 cally intensified transport by standing eddies (red lines in Figure 5), reflecting the pres-436 ence of meanders or separations of the alongshore current that enhance exchange across 437 the shelf break. To a lesser extent, we also observe hot-spots driven by locally intensi-438 fied transient eddies, although their magnitude and spatial variability are smaller than 439 for standing eddies. 440

In the SBL, we highlight the region south of Cape Blanco as the main pathway of surface Fe export, with two large peaks near Cape Sebastian (42.35°N) and Cape Blanco (42.83°N). This standing-eddy export pathway, further intensified by transient eddies, is likely fueled by strong, localized upwelling along the Northern California coast (Damien et al., 2023). A secondary region of enhanced Fe export is located near the Columbia River estuary.

In the BBL, multiple hot-spots of Fe transport are linked to the coastal bathymetry, which in turns dictates the location of meanders in the mean bottom current. Three major hot-spots are located at the southern edge of the Heceta Banks ( $43.95^{\circ}N$ ), the Nehalem Banks ( $45.95^{\circ}N - 46.40^{\circ}$ ), and the Northern Juan de Fuca Canyon (48.23N - 48.50N). The cross-shore Fe flux by standing eddies there exceeds  $30 \cdot 10^{-9}$  mol m<sup>-2</sup> s<sup>-1</sup>. Two secondary hot-spots with smaller offshore transport ( $\sim 20 \times 10^{-9}$  mol m<sup>-2</sup> s<sup>-1</sup>) are located north of Cape Blanco ( $43^{\circ}N$ ) and Grays Canyon ( $47.04^{\circ}N$ ).

We note that hot-spots of eddy transport could be related to regions of formation of subsurface coherent eddies, which are commonly observed in this region (Pelland et al., 2013; McCoy et al., 2020). The model indeed shows a rich population of subsurface eddies just offshore of the continental slope, particularly during the fall season (Figure S5). Consistent with their formation by topographic interactions (Molemaker et al., 2015), these subsurface eddies trap Fe-rich BBL waters in their cores (Figure S6), subsequently transporting Fe offshore, thus contributing to Fe export from the continental shelf.

461 462

# 3.3.3 Contribution of the California Undercurrent to the shelf-to-basin Fe transport

The importance of standing eddies and meanders in driving hot-spots of Fe exchange across the shelf break suggests a major role for the circulation dynamics of the California Undercurrent. Following upwelling, when both the offshore Fe transport and the undercurrent are seasonally the strongest (Figure 3a), we observe a high correlation (R=0.93) between the alongshore Fe and volume transports along the shelf (Figure 6a). This indicates that alongshore variability of the cross-shore Fe transport, on spatial scale of the order of 10 to 100 km, isprimarily driven by mean current patterns. Figure 6. Role of the California Undercurrent for cross-shelf Fe transport in the bottom boundary layer (BBL). (a) Time-averaged Fe transport  $(10^{-9} \text{ mol m}^{-2}\text{s}^{-1}, \text{ solid red line})$  and cross-shelf velocity (m s<sup>-1</sup>, solid blue line) in the BBL between August and October. (b) Time averaged Fe release from the sediment  $(10^{-10} \text{ mol m}^{-2}\text{s}^{-1}, \text{ solid red line})$  and bottom O<sub>2</sub> concentrations (mmol m<sup>-3</sup>, solid blue line) along the 200 m isobath between August and October. (c) Mean horizontal currents averaged in the 100-300 m layer between August and October. Colors show the current velocity; arrows the current direction, for speed above 0.08 m s<sup>-1</sup>. The black solid line shows the 200 m isobath. (d) Along-isobath component of the mean flow (m s<sup>-1</sup>) near the bottom. Positive values (red colors) indicate a flow with the slope to its right. (e) Ekman transport (m<sup>2</sup> s<sup>-1</sup>) in the BBL. Positive values (red colors) indicate downhill Ekman transport.. In (d) and (e), the black solid lines show the 200 m and 1000 m isobaths.

However, alongshore variability in dFe concentrations on the shelf is also impor-470 tant. The progressive increase of the cross-shore Fe flux relative to the volume flux north 471 of Cape Blanco (Figure 6a) reflects a concomitant increase in dFe concentrations on the 472 shelf. These in turn can be explained by larger benchic inputs (Figure 6b) to low- $O_2$  bot-473 tom waters. North of Cape Blanco, the ratio between the Fe and volume flux is much 474 larger for the offshore transport than the inshore transport, confirming the Fe enrichment of shelf waters transported to the open ocean. Thus, recurring low-O<sub>2</sub> conditions 476 on the shelf support high benthic fluxes that increase dFe concentration on the shelf and 477 enhance offshore dFe transport. The influence of high benthic dFe release can be observed 478 on relatively large spatial scales, on the order of 100 km, in particular between 43.5  $^{\circ}$ N 479 and 47.5 °N. In contrast, downhill flow in the BBL shapes the shelf-to-basin dFe trans-480 port on spatial scales of tens of km. 481

These considerations apply to the three major hot-spots of Fe export located near the southern Heceta and Nehalem Banks, and the Northern Juan de Fuca Canyon. Here, vigorous dFe export is mainly driven by enhanced volume transport associated with standing eddies and meanders, but with a significant contribution from locally intense release of Fe from low-O<sub>2</sub> sediment. In contrast, at two secondary hot-spots north of Cape Blanco and north of Grays Canyon, benthic Fe inputs are not particularly enhanced relative to the surrounding waters.

On the outer shelf, enhanced volume fluxes correspond to local intensification of
the California Undercurrent (Figure 6c). Episodes of detachment of the California Undercurrent from the continental shelf facilitate bottom Fe export in the southern part
of the Heceta Banks and the Northern Juan de Fuca Canyon. In contrast, the hot-spot
of Fe transport at the Nehalem Banks does not correspond to a significant detachment
of the California Undercurrent from the upper slope, suggesting a possible important role
for BBL dynamics.

A more direct assessment of the importance of Undercurrent-topographic interac-496 tions is provided by analysis of the along-isobath component of the mean flow near the 497 bottom, which we diagnose as  $\hat{z} \cdot (\vec{U_b} \times \vec{\nabla} H) / |\vec{\nabla} H|$ , where  $\hat{z}$  is the vertical unit vector, 498  $U_b$  the velocity at the bottom, and H the bottom topography. This quantity is positive 499 nearly everywhere, i.e., the bottom current flows with the slope to its right (Figure 6 d). 500 Larger bottom velocities occur around or just shallower of the 200 m isobath, where the 501 core of the Undercurrent is found closer to the seafloor. These local maxima are closely 502 correlated with intensification of the Undercurrent (Figure 6 c). Frictional interactions 503 and mixing generate an Ekman transport in the BBL. We diagnose the cross-isobath com-504 ponent of this Ekman transport as  $-\frac{1}{\rho f}\hat{z}\cdot\vec{\tau_b}\times\vec{\nabla}H/|\vec{\nabla}H|$  (Figure 6e), where  $\rho$  is the density, f the Coriolis term, and  $\vec{\tau_b}$  the mean current stress at the bottom. Along the 505 506

shelf, the mean Ekman transport in the BBL is directed downhill, and peaks around or 507 just above the 200 m isobath, reflecting a more intense drag from the poleward Under-508 current. Averaged between isobaths 150 m and 250 m, the alongshore bottom poleward 509 current and downhill Ekman transport are significantly correlated (R=0.91). Further-510 more, local maxima in the downhill Ekman transport are generally co-located with Fe 511 transport hot-spots (Figure 6 a). In addition, considering a BBL thickness of 25 m, the 512 average mean velocity within the BBL at the hot-spot locations ranges from 0.02 to 0.04513 m s<sup>-1</sup>. These relatively large velocities suggest that the downslope Ekman transport caused 514 by the Undercurrent plays a major role in transport of Fe away from the continental shelf. 515

## 516 4 Discussion and Conclusions

<sup>517</sup> Our high-resolution simulations reveal that the continental shelf of the U.S. West <sup>518</sup> Coast is a major source of Fe for the North Pacific Ocean. The majority of this Fe is lo-<sup>519</sup> cally released by the sediment under low-O<sub>2</sub> conditions. While most of this Fe (77%) is <sup>520</sup> scavenged by sinking particles, or biologically taken up on the shelf, a substantial frac-<sup>521</sup> tion (17%) escapes removal and is transported offshore by a combination of mean and <sup>522</sup> eddy currents, ultimately enhancing primary production in the strongly Fe-limited open-<sup>523</sup> ocean environment. .

We highlight two main pathways for the shelf-to-basin Fe transport along the north-524 ern U.S. West Coast. The first, in the SBL, is responsible for 19% of the total transport, 525 and is mostly active during upwelling. The second, in the BBL, is responsible for 46%526 of the total transport and is active year-round. These findings are consistent with re-527 sults by Siedlecki et al. (2012), but emphasize the dynamics of the California Undercur-528 rent and its interactions with the seafloor. Amplification of BBL Fe transport in the wake 529 of upwelling reflects a combination of more vigorous bottom currents, and more intense 530 benthic Fe release under seasonal hypoxia (Severmann et al., 2010). 531

Several hot-spots of cross-shelf Fe exchange can be observed along the coast, driven by meanders of the California Undercurrent, and enhanced by local maxima in benthic Fe release in low-O<sub>2</sub> bottom waters. Standing and transient eddies contribute each to about one-third of the total Fe transport in the SBL, and increase transport in the BBL by nearly 50%. In the water column interior, eddies oppose the mean circulation, sustaining net offshore Fe transport despite the mean upwelling circulation directed inshore.

While model biases remain, a realistic representation of the cross-shore dissolved 538 539 Fe gradients and fine-scale circulation along the shelf (Damien et al., 2023) suggests that our findings are robust to model assumptions and can be qualitatively extended to other 540 productive margins with similar circulation and low-O<sub>2</sub> conditions. Release from the sed-541 iment is a dominant source of Fe not only in the California Current, but also in other 542 EBUS and low-O<sub>2</sub> continental margins (Elrod et al., 2004; Johnson et al., 1999; Sever-543 mann et al., 2010; Lam et al., 2006; T. Liu et al., 2022). Because of the widespread dis-544 tribution of coastal low- $O_2$  environments (Breitburg et al., 2018; Fennel & Testa, 2019) 545 benthic Fe fluxes from continental margins likely impacts primary production in both 546 nearshore and offshore waters over vast parts of the global ocean (Elrod et al., 2004; John-547 son et al., 1999; Severmann et al., 2010; Lam et al., 2006; T. Liu et al., 2022). Extrapolating our findings for the U.S. West Coast, we argue that a better characterization of 549 the fine-scale mechanisms controlling the shelf-to-basin Fe transport is crucial for un-550 derstanding variability in oceanic primary production and to improve ocean biogeochem-551 ical models from regional to global scales (Tagliabue, Williams, et al., 2014; Boyd & Tagli-552 abue, 2015; Tagliabue et al., 2016). 553

Recent studies based on observations (Wong et al., 2022) and models (Misumi et al., 2021) suggest the presence of preferential export pathways for shelf-derived Fe in the North Pacific, facilitated by protection by organic ligands and interaction with slowly sinking particles. A more sophisticated representation of Fe sources and ligand dynamics in our model would likely improve its ability to capture the observed range of Fe variability. This would lead to higher Fe concentrations and stronger gradients, and potentially greater transport than currently found, in particular by eddies. Thus, the quantitative results presented here should be interpreted cautiously and are likely to represent a lower bound for the magnitude of the shelf-to-basin Fe transport of the real ocean.

More importantly, our results expand previous findings on the importance of fine-563 scale circulation from other basins, such as subarctic Pacific, subtropical Atlantic, and 564 the Southern Ocean, which highlighted the role of eddies in the delivery of dFe and macronu-565 trients from continental margins to the open ocean (Fiechter & Moore, 2012; Conway 566 et al., 2018; Jersild et al., 2021; Lovecchio et al., 2022; Frenger et al., 2018; St-Laurent 567 et al., 2019). We emphasize the importance of mesoscale and submesoscale currents to 568 enhance or counterbalance the mean circulation, not just in the open ocean, but specif-569 ically on the continental shelf where Fe inputs are greatest. These fine-scale circulation 570 patterns not only include transient eddies and cross-shelf meanders in the prevailing cur-571 rents but also subsurface coherent eddies (Pelland et al., 2013) that trap Fe-laden BBL 572 waters (Molemaker et al., 2015) and transport them offshore, often hundreds to thou-573 sands km away from the margins where they originate from (McCoy et al., 2020). A clear 574 separation of the transport by subsurface coherent eddies from that of other transient 575 eddies would require detecting and tracking them in model output (Frenger et al., 2018). 576 We also note that our model configuration does not include tidal motions, which would 577 cause a tidal rectification of advective Fe transport — i.e., a net Fe flux averaged over 578 a tidal cycle — and increased vertical mixing near the bottom, potentially enhancing the 579 shelf-to-basin transport. We leave a detailed analysis of these dynamics to future work. 580

The physical and biogeochemical processes that govern the shelf-to-basin Fe trans-581 port, such as benthic release and biological uptake, are likely to undergo significant changes 582 in a future climate, following widespread oceanic warming, changes in circulation, and 583 O<sub>2</sub> loss (T. Liu et al., 2022; Wallmann et al., 2022; Kwiatkowski et al., 2020). In addi-584 tion, the shelf-to-basin pathways described here are expected to affect the cross-shore 585 transport of non-dissolved Fe pools (in particular suspended Fe minerals), as well as other 586 trace elements (Weber et al., 2018; Richon et al., 2020), which can also modulate pri-587 mary production in far-field regions. We argue that future studies should combine an 588 improved representation of Fe cycle processes — in particular ligand and particulate dy-589 namics — with a more accurate understanding of the small-scale physical circulation along 590 continental margins, as informed by high-resolution models and observational campaigns. 591 In turn, a correct representation of the shelf-to-basin transport of Fe, trace metals, and 592 other limiting nutrients is essential to improve current models used for ocean biogeochem-593 istry and climate change studies (Tagliabue et al., 2016, 2020). 594

## 595 5 Open Research

The ROMS-BEC model code used to generate the simulations can be found manuscript 596 submitted to Global Biogeochemical Cycles on the Zenodo repository, under the follow-597 ing DOI: (Kessouri et al., 2022) https://doi.org/10.5281/zenodo.3988618. Because of the 598 size, model outputs can not be deposited on a public repository. The simulations are re-599 producible using the setup and forcing described. The compilation of Fe observations 600 along the US West Coast can be found at the Biological and Chemical Oceanography 601 Data Management Office (BCO-DMO) under the following DOI: (link will be provided 602 before publication). 603

# Appendix A Eddy decomposition of the Fe transport and online computation

Following the approach by Lee and Coward (2003), we diagnose the spatial and temporal variabilities of the shelf-to-basin Fe transport flux by deposing it into a mean flux plus two eddy-induced fluxes. The approach involves two low-pass filters, one in time and one in space, as described in the main text. First, the cross-shelf Fe flux, T = u Fe is decomposed into time mean and fluctuating components as:

$$u = \overline{u} + u'$$
 and  $Fe = \overline{Fe} + Fe'$ , (A1)

We then apply a spatial decomposition into alongshore mean and alongshore variations to the temporal mean component (A2) or to both components (A3) as:

$$u = \overline{[u]} + \overline{u^*} + u' \quad \text{and} \quad Fe = \overline{[Fe]} + \overline{Fe^*} + Fe'$$
 (A2)

or

$$u = \overline{[u]} + \overline{u^*} + [u'] + u'^* \quad \text{and} \quad Fe = \overline{[Fe]} + \overline{Fe^*} + [Fe'] + Fe'^* \tag{A3}$$

Here, by construction,  $\overline{u'} = 0$ ,  $\overline{Fe'} = 0$ ,  $[u^*] = 0$ , and  $[Fe^*] = 0$ , so that the transport T = u Fe has the following property:

$$\overline{u\,Fe} = \overline{u}\,\overline{Fe} + \overline{u'\,Fe'} \tag{A4}$$

$$[u Fe] = [u] [Fe] + [u^* Fe^*]$$
(A5)

(A6)

Therefore, the alongshore and temporal mean Fe transport,  $[\overline{T}]$ , is simply :

$$[\overline{T}] = [\overline{u} F e] = [\overline{u}] [\overline{F} e] + [\overline{u}^* \overline{F} e^*] + [\overline{u' F e'}] \quad \text{from A2}$$
(A7)

or

$$[\overline{T}] = [\overline{uFe}] = [\overline{u}][\overline{Fe}] + [\overline{u}^*\overline{Fe}^*] + [\overline{u'}][\overline{Fe'}] + [\overline{u'^*Fe'^*}] \quad \text{from A3}$$
(A8)

We further define the mean, standing eddy, and transient eddy transport terms as:

$$[\overline{T^{MM}}] = [\overline{u}][\overline{Fe}] \tag{A9}$$

$$[\overline{T^{SE}}] = [\overline{u}^* \overline{Fe}^*] \tag{A10}$$

$$[\overline{T^{TE}}] = [\overline{u'Fe'}] = \overline{[u'][Fe']} + [\overline{u'^*Fe'^*}]$$
(A11)

10 -

611 612

613 614

As discussed in the main text, 
$$[T^{MM}]$$
 is the cross-shelf Fe transport caused by the climatological mean circulation and Fe distribution,  $[\overline{T^{SE}}]$  is the cross-shelf transport caused by meanders and standing eddies that intersect the shelf break, and  $[\overline{T^{TE}}]$  is the cross-shelf transport caused by transient eddies.

A caveat of this approach is the need to save u and Fe at a frequency high enough to capture the variability allowed by the temporal and spatial resolution of the model, (i.e., submesoscale). Considering the long duration of the simulations needed to achieve statistically robust results, on the order of several years or longer, this implies high output storage requirements that are currently unfeasible. To overcome this limitation, we compute and average T, u, and Fe online, as the model runs, and save them at daily frequency. This allows us to capture signals at frequencies as high as captured by the model. Then, we compute the terms in the eddy decomposition offline by difference, applying the flux formulation on filtered u and Fe as:

$$T = T^{MM} + T^{SE} + T^{TE}$$
$$T^{MM} = [\overline{u}] [\overline{Fe}]$$
$$T^{SE} = \overline{u} \overline{Fe} - [\overline{u}] [\overline{Fe}]$$
$$T^{TE} = T - \overline{u} \overline{Fe}$$

## 615 Acknowledgments

Funding for this work was provided by the US National Science Foundation, grant OCE-2023493 and OCE-1847687 to DB. This work used the Expanse system at the San Diego Supercomputer Center through allocation TG-OCE170017 from the Advanced Cyber infrastructure Coordination Ecosystem: Services and Support (ACCESS) program, which is supported by National Science Foundation grants 2138259, 2138286, 2138307, 2137603, and 2138296.

## 622 References

623	Armstrong, R. A., Lee, C., Hedges, J. I., Honjo, S., & Wakeham, S. G. (2001).
624	A new, mechanistic model for organic carbon fluxes in the ocean based
625	on the quantitative association of poc with ballast minerals. Deep Sea
626	Research Part II: Topical Studies in Oceanography, 49(1), 219-236. Re-
627	trieved from https://www.sciencedirect.com/science/article/pii/
628	S0967064501001011 (The US JGOFS Synthesis and Modeling Project: Phase
629	1) doi: https://doi.org/10.1016/S0967-0645(01)00101-1
630	Biller, D. V., & Bruland, K. W. (2013). Sources and distributions of mn, fe, co, ni,
631	cu, zn, and cd relative to macronutrients along the central california coast dur-
632	ing the spring and summer upwelling season. Marine Chemistry, 155, 50-70.
633	Retrieved from https://www.sciencedirect.com/science/article/pii/
634	S0304420313001254 doi: https://doi.org/10.1016/j.marchem.2013.06.003
635	Biller, D. V., Coale, T. H., Till, R. C., Smith, G. J., & Bruland, K. W. (2013).
636	Coastal iron and nitrate distributions during the spring and summer upwelling
637	season in the central california current upwelling regime. Continental Shelf
638	Research, 66, 58-72. Retrieved from https://www.sciencedirect.com/
639	science/article/pii/S0278434313002422 doi: https://doi.org/10.1016/
640	j.csr.2013.07.003
641	Boiteau, R. M., Till, C. P., Coale, T. H., Fitzsimmons, J. N., Bruland, K. W., &
642	Repeta, D. J. (2019). Patterns of iron and siderophore distributions across
643	the california current system. Limnology and Oceanography, $64(1)$ , 376-389.
644	Retrieved from https://aslopubs.onlinelibrary.wiley.com/doi/abs/
645	10.1002/lno.11046 doi: https://doi.org/10.1002/lno.11046
646	Boyd, P. W., & Ellwood, M. J. (2010). The biogeochemical cycle of iron in the
647	ocean [Journal Article]. Nature Geosci, 3(10), 675-682. Retrieved from
648	http://dx.doi.org/10.1038/ngeo964 doi: http://www.nature.com/ngeo/
649	journal/v3/n10/abs/ngeo964.html#supplementary-information
650	Boyd, P. W., & Tagliabue, A. (2015). Using the l* concept to explore controls on
651	the relationship between paired ligand and dissolved iron concentrations in
652	the ocean [Journal Article]. Marine Chemistry, 173, 52-66. Retrieved from
653	http://www.sciencedirect.com/science/article/pii/S0304420314002254
654	doi: http://dx.doi.org/10.1016/j.marchem.2014.12.003
655	Breitburg, D., Levin, L. A., Oschlies, A., Grégoire, M., Chavez, F. P., Conley, D. J., Zhang, L. (2018). Declining guygen in the global accord and constal waters
656	Zhang, J. (2018). Declining oxygen in the global ocean and coastal waters.

657	Science, 359(6371), eaam7240. Retrieved from https://www.science.org/
658	doi/abs/10.1126/science.aam7240 doi: $10.1126$ /science.aam7240
659	Buck, K. N., Selph, K. E., & Barbeau, K. A. (2010). Iron-binding ligand pro-
660	duction and copper speciation in an incubation experiment of antarctic
661	peninsula shelf waters from the bransfield strait, southern ocean [Jour-
662	nal Article]. $Marine Chemistry, 122(1-4), 148-159.$ Retrieved from
663	http://www.sciencedirect.com/science/article/pii/S0304420310000812
664	doi: http://dx.doi.org/10.1016/j.marchem.2010.06.002
665	Bundy, R. M., Abdulla, H. A., Hatcher, P. G., Biller, D. V., Buck, K. N., & Bar-
666	beau, K. A. (2015). Iron-binding ligands and humic substances in the
667	san francisco bay estuary and estuarine-influenced shelf regions of coastal
668	california. Marine Chemistry, 173, 183-194. Retrieved from https://
669	www.sciencedirect.com/science/article/pii/S0304420314002199
670	(SCOR WG 139: Organic Ligands – A Key Control on Trace Metal Biogeo-
671	chemistry in the Ocean) doi: https://doi.org/10.1016/j.marchem.2014.11.005
672	Bundy, R. M., Biller, D. V., Buck, K. N., Bruland, K. W., & Barbeau, K. A. (2014).
673	Distinct pools of dissolved iron-binding ligands in the surface and benthic boundary layer of the collifornia summation. $Limmalogy and Ocean complex, 50(2)$
674	boundary layer of the california current. Limnology and Oceanography, 59(3), 769-787. Retrieved from https://aslopubs.onlinelibrary.wiley.com/
675	doi/abs/10.4319/10.2014.59.3.0769 doi: https://doi.org/10.4319/
676 677	lo.2014.59.3.0769
678	Bundy, R. M., Jiang, M., Carter, M., & Barbeau, K. A. (2016). Iron-binding
679	ligands in the southern california current system: Mechanistic studies. Fron-
680	tiers in Marine Science, 3. Retrieved from https://www.frontiersin.org/
681	articles/10.3389/fmars.2016.00027 doi: 10.3389/fmars.2016.00027
682	Capet, X., McWilliams, J. C., Molemaker, M. J., & Shchepetkin, A. F. (2008).
683	Mesoscale to submesoscale transition in the california current system. part
684	i: Flow structure, eddy flux, and observational tests. Journal of Phys-
004	1.110 subult, eacy max, and observational tests. $5000000000000000000000000000000000000$
685	ical Oceanography, 38(1), 29 - 43. Retrieved from https://journals
685	ical Oceanography, 38(1), 29 - 43. Retrieved from https://journals
685 686	ical Oceanography, 38(1), 29 - 43. Retrieved from https://journals.ametsoc.org/view/journals/phoc/38/1/2007jpo3671.1.xml doi:
685 686 687	<pre>ical Oceanography, 38(1), 29 - 43. Retrieved from https://journals .ametsoc.org/view/journals/phoc/38/1/2007jpo3671.1.xml doi: 10.1175/2007JPO3671.1 Chappell, P., EV, A., KA, B., RM, B., JW, M., J, V., &amp; BD, J. (2019). Pat- terns of diatom diversity correlate with dissolved trace metal concentra-</pre>
685 686 687 688	<pre>ical Oceanography, 38(1), 29 - 43. Retrieved from https://journals .ametsoc.org/view/journals/phoc/38/1/2007jpo3671.1.xml doi: 10.1175/2007JPO3671.1 Chappell, P., EV, A., KA, B., RM, B., JW, M., J, V., &amp; BD, J. (2019). Pat- terns of diatom diversity correlate with dissolved trace metal concentra- tions and longitudinal position in the northeast pacific coastal-offshore</pre>
685 686 687 688 689	<ul> <li>ical Oceanography, 38(1), 29 - 43. Retrieved from https://journals.ametsoc.org/view/journals/phoc/38/1/2007jpo3671.1.xml doi: 10.1175/2007JPO3671.1</li> <li>Chappell, P., EV, A., KA, B., RM, B., JW, M., J, V., &amp; BD, J. (2019). Patterns of diatom diversity correlate with dissolved trace metal concentrations and longitudinal position in the northeast pacific coastal-offshore transition zone. Marine Ecology Progress Series, 609, 69-86. Retrieved</li> </ul>
685 686 687 688 689 690	<pre>ical Oceanography, 38(1), 29 - 43. Retrieved from https://journals .ametsoc.org/view/journals/phoc/38/1/2007jpo3671.1.xml doi: 10.1175/2007JPO3671.1 Chappell, P., EV, A., KA, B., RM, B., JW, M., J, V., &amp; BD, J. (2019). Pat- terns of diatom diversity correlate with dissolved trace metal concentra- tions and longitudinal position in the northeast pacific coastal-offshore transition zone. Marine Ecology Progress Series, 609, 69-86. Retrieved from https://www.int-res.com/abstracts/meps/v609/p69-86/ doi:</pre>
685 686 687 688 689 690 691	<pre>ical Oceanography, 38(1), 29 - 43. Retrieved from https://journals .ametsoc.org/view/journals/phoc/38/1/2007jpo3671.1.xml doi: 10.1175/2007JPO3671.1</pre> Chappell, P., EV, A., KA, B., RM, B., JW, M., J, V., & BD, J. (2019). Pat- terns of diatom diversity correlate with dissolved trace metal concentra- tions and longitudinal position in the northeast pacific coastal-offshore transition zone. Marine Ecology Progress Series, 609, 69-86. Retrieved from https://www.int-res.com/abstracts/meps/v609/p69-86/ doi: 10.3354/meps12810
685 686 687 688 689 690 691 692	<ul> <li>ical Oceanography, 38(1), 29 - 43. Retrieved from https://journals.ametsoc.org/view/journals/phoc/38/1/2007jpo3671.1.xml doi: 10.1175/2007JPO3671.1</li> <li>Chappell, P., EV, A., KA, B., RM, B., JW, M., J, V., &amp; BD, J. (2019). Patterns of diatom diversity correlate with dissolved trace metal concentrations and longitudinal position in the northeast pacific coastal-offshore transition zone. Marine Ecology Progress Series, 609, 69-86. Retrieved from https://www.int-res.com/abstracts/meps/v609/p69-86/ doi: 10.3354/meps12810</li> <li>Chase, Z., Johnson, K. S., Elrod, V. A., Plant, J. N., Fitzwater, S. E., Pickell, L.,</li> </ul>
685 686 687 688 689 690 691 692 693	<ul> <li>ical Oceanography, 38(1), 29 - 43. Retrieved from https://journals.ametsoc.org/view/journals/phoc/38/1/2007jpo3671.1.xml doi: 10.1175/2007JPO3671.1</li> <li>Chappell, P., EV, A., KA, B., RM, B., JW, M., J, V., &amp; BD, J. (2019). Patterns of diatom diversity correlate with dissolved trace metal concentrations and longitudinal position in the northeast pacific coastal-offshore transition zone. Marine Ecology Progress Series, 609, 69-86. Retrieved from https://www.int-res.com/abstracts/meps/v609/p69-86/ doi: 10.3354/meps12810</li> <li>Chase, Z., Johnson, K. S., Elrod, V. A., Plant, J. N., Fitzwater, S. E., Pickell, L., &amp; Sakamoto, C. M. (2005). Manganese and iron distributions off cen-</li> </ul>
685 686 687 688 690 691 692 693 694	<ul> <li>ical Oceanography, 38(1), 29 - 43. Retrieved from https://journals.ametsoc.org/view/journals/phoc/38/1/2007jpo3671.1.xml doi: 10.1175/2007JPO3671.1</li> <li>Chappell, P., EV, A., KA, B., RM, B., JW, M., J, V., &amp; BD, J. (2019). Patterns of diatom diversity correlate with dissolved trace metal concentrations and longitudinal position in the northeast pacific coastal-offshore transition zone. Marine Ecology Progress Series, 609, 69-86. Retrieved from https://www.int-res.com/abstracts/meps/v609/p69-86/ doi: 10.3354/meps12810</li> <li>Chase, Z., Johnson, K. S., Elrod, V. A., Plant, J. N., Fitzwater, S. E., Pickell, L., &amp; Sakamoto, C. M. (2005). Manganese and iron distributions off central california influenced by upwelling and shelf width. Marine Chem-</li> </ul>
685 686 687 688 690 691 692 693 694 695 696	<ul> <li>ical Oceanography, 38(1), 29 - 43. Retrieved from https://journals.ametsoc.org/view/journals/phoc/38/1/2007jpo3671.1.xml doi: 10.1175/2007JPO3671.1</li> <li>Chappell, P., EV, A., KA, B., RM, B., JW, M., J, V., &amp; BD, J. (2019). Patterns of diatom diversity correlate with dissolved trace metal concentrations and longitudinal position in the northeast pacific coastal-offshore transition zone. Marine Ecology Progress Series, 609, 69-86. Retrieved from https://www.int-res.com/abstracts/meps/v609/p69-86/ doi: 10.3354/meps12810</li> <li>Chase, Z., Johnson, K. S., Elrod, V. A., Plant, J. N., Fitzwater, S. E., Pickell, L., &amp; Sakamoto, C. M. (2005). Manganese and iron distributions off central california influenced by upwelling and shelf width. Marine Chemistry, 95(3), 235-254. Retrieved from https://www.sciencedirect.com/</li> </ul>
685 686 687 688 690 691 692 693 694 695 696 697 698	<ul> <li>ical Oceanography, 38(1), 29 - 43. Retrieved from https://journals .ametsoc.org/view/journals/phoc/38/1/2007jpo3671.1.xml doi: 10.1175/2007JPO3671.1</li> <li>Chappell, P., EV, A., KA, B., RM, B., JW, M., J, V., &amp; BD, J. (2019). Patterns of diatom diversity correlate with dissolved trace metal concentrations and longitudinal position in the northeast pacific coastal-offshore transition zone. Marine Ecology Progress Series, 609, 69-86. Retrieved from https://www.int-res.com/abstracts/meps/v609/p69-86/ doi: 10.3354/meps12810</li> <li>Chase, Z., Johnson, K. S., Elrod, V. A., Plant, J. N., Fitzwater, S. E., Pickell, L., &amp; Sakamoto, C. M. (2005). Manganese and iron distributions off central california influenced by upwelling and shelf width. Marine Chemistry, 95(3), 235-254. Retrieved from https://doi.org/10.1016/</li> </ul>
685 686 687 688 690 691 692 693 694 695 696 697 698 699	<ul> <li>ical Oceanography, 38(1), 29 - 43. Retrieved from https://journals.ametsoc.org/view/journals/phoc/38/1/2007jpo3671.1.xml doi: 10.1175/2007JPO3671.1</li> <li>Chappell, P., EV, A., KA, B., RM, B., JW, M., J, V., &amp; BD, J. (2019). Patterns of diatom diversity correlate with dissolved trace metal concentrations and longitudinal position in the northeast pacific coastal-offshore transition zone. Marine Ecology Progress Series, 609, 69-86. Retrieved from https://www.int-res.com/abstracts/meps/v609/p69-86/ doi: 10.3354/meps12810</li> <li>Chase, Z., Johnson, K. S., Elrod, V. A., Plant, J. N., Fitzwater, S. E., Pickell, L., &amp; Sakamoto, C. M. (2005). Manganese and iron distributions off central california influenced by upwelling and shelf width. Marine Chemistry, 95(3), 235-254. Retrieved from https://www.sciencedirect.com/science/article/pii/S0304420304002506 doi: https://doi.org/10.1016/j.marchem.2004.09.006</li> </ul>
685 686 687 689 690 691 692 693 694 694 694 695 696 699 700	<ul> <li>ical Oceanography, 38(1), 29 - 43. Retrieved from https://journals.ametsoc.org/view/journals/phoc/38/1/2007jpo3671.1.xml doi: 10.1175/2007JPO3671.1</li> <li>Chappell, P., EV, A., KA, B., RM, B., JW, M., J, V., &amp; BD, J. (2019). Patterns of diatom diversity correlate with dissolved trace metal concentrations and longitudinal position in the northeast pacific coastal-offshore transition zone. Marine Ecology Progress Series, 609, 69-86. Retrieved from https://www.int-res.com/abstracts/meps/v609/p69-86/ doi: 10.3354/meps12810</li> <li>Chase, Z., Johnson, K. S., Elrod, V. A., Plant, J. N., Fitzwater, S. E., Pickell, L., &amp; Sakamoto, C. M. (2005). Manganese and iron distributions off central california influenced by upwelling and shelf width. Marine Chemistry, 95(3), 235-254. Retrieved from https://www.sciencedirect.com/science/article/pii/S0304420304002506 doi: https://doi.org/10.1016/j.marchem.2004.09.006</li> <li>Chase, Z., Strutton, P. G., &amp; Hales, B. (2007). Iron links river runoff and shelf</li> </ul>
685 686 687 688 690 691 692 693 694 695 695 695 699 700 701	<ul> <li>ical Oceanography, 38(1), 29 - 43. Retrieved from https://journals.ametsoc.org/view/journals/phoc/38/1/2007jpo3671.1.xml doi: 10.1175/2007JPO3671.1</li> <li>Chappell, P., EV, A., KA, B., RM, B., JW, M., J, V., &amp; BD, J. (2019). Patterns of diatom diversity correlate with dissolved trace metal concentrations and longitudinal position in the northeast pacific coastal-offshore transition zone. Marine Ecology Progress Series, 609, 69-86. Retrieved from https://www.int-res.com/abstracts/meps/v609/p69-86/ doi: 10.3354/meps12810</li> <li>Chase, Z., Johnson, K. S., Elrod, V. A., Plant, J. N., Fitzwater, S. E., Pickell, L., &amp; Sakamoto, C. M. (2005). Manganese and iron distributions off central california influenced by upwelling and shelf width. Marine Chemistry, 95(3), 235-254. Retrieved from https://www.sciencedirect.com/science/article/pii/S0304420304002506 doi: https://doi.org/10.1016/j.marchem.2004.09.006</li> <li>Chase, Z., Strutton, P. G., &amp; Hales, B. (2007). Iron links river runoff and shelf width to phytoplankton biomass along the u.s. west coast. Geophysical Re-</li> </ul>
685 686 687 688 690 691 692 693 694 695 696 697 698 699 700 701	<ul> <li>ical Oceanography, 38(1), 29 - 43. Retrieved from https://journals.ametsoc.org/view/journals/phoc/38/1/2007jpo3671.1.xml doi: 10.1175/2007JPO3671.1</li> <li>Chappell, P., EV, A., KA, B., RM, B., JW, M., J, V., &amp; BD, J. (2019). Patterns of diatom diversity correlate with dissolved trace metal concentrations and longitudinal position in the northeast pacific coastal-offshore transition zone. Marine Ecology Progress Series, 609, 69-86. Retrieved from https://www.int-res.com/abstracts/meps/v609/p69-86/ doi: 10.3354/meps12810</li> <li>Chase, Z., Johnson, K. S., Elrod, V. A., Plant, J. N., Fitzwater, S. E., Pickell, L., &amp; Sakamoto, C. M. (2005). Manganese and iron distributions off central california influenced by upwelling and shelf width. Marine Chemistry, 95(3), 235-254. Retrieved from https://www.sciencedirect.com/science/article/pii/S0304420304002506 doi: https://doi.org/10.1016/j.marchem.2004.09.006</li> <li>Chase, Z., Strutton, P. G., &amp; Hales, B. (2007). Iron links river runoff and shelf width to phytoplankton biomass along the u.s. west coast. Geophysical Research Letters, 34(4). Retrieved from https://agupubs.onlinelibrary</li> </ul>
685 686 687 689 690 691 692 693 694 695 696 696 699 700 701 702 703	<ul> <li>ical Oceanography, 38(1), 29 - 43. Retrieved from https://journals.ametsoc.org/view/journals/phoc/38/1/2007jpo3671.1.xml doi: 10.1175/2007JPO3671.1</li> <li>Chappell, P., EV, A., KA, B., RM, B., JW, M., J, V., &amp; BD, J. (2019). Patterns of diatom diversity correlate with dissolved trace metal concentrations and longitudinal position in the northeast pacific coastal-offshore transition zone. Marine Ecology Progress Series, 609, 69-86. Retrieved from https://www.int-res.com/abstracts/meps/v609/p69-86/ doi: 10.3354/meps12810</li> <li>Chase, Z., Johnson, K. S., Elrod, V. A., Plant, J. N., Fitzwater, S. E., Pickell, L., &amp; Sakamoto, C. M. (2005). Manganese and iron distributions off central california influenced by upwelling and shelf width. Marine Chemistry, 95(3), 235-254. Retrieved from https://www.sciencedirect.com/science/article/pii/S0304420304002506 doi: https://doi.org/10.1016/j.marchem.2004.09.006</li> <li>Chase, Z., Strutton, P. G., &amp; Hales, B. (2007). Iron links river runoff and shelf width to phytoplankton biomass along the u.s. west coast. Geophysical Research Letters, 34(4). Retrieved from https://agupubs.onlinelibrary.wiley.com/doi/abs/10.1029/2006GL028069 doi: https://doi.org/10.1029/</li> </ul>
685 686 687 690 691 692 693 694 695 696 697 696 699 700 701 702 703	<ul> <li>ical Oceanography, 38(1), 29 - 43. Retrieved from https://journals .ametsoc.org/view/journals/phoc/38/1/2007jpo3671.1.xml doi: 10.1175/2007JPO3671.1</li> <li>Chappell, P., EV, A., KA, B., RM, B., JW, M., J, V., &amp; BD, J. (2019). Pat- terns of diatom diversity correlate with dissolved trace metal concentra- tions and longitudinal position in the northeast pacific coastal-offshore transition zone. Marine Ecology Progress Series, 609, 69-86. Retrieved from https://www.int-res.com/abstracts/meps/v609/p69-86/ doi: 10.3354/meps12810</li> <li>Chase, Z., Johnson, K. S., Elrod, V. A., Plant, J. N., Fitzwater, S. E., Pickell, L., &amp; Sakamoto, C. M. (2005). Manganese and iron distributions off cen- tral california influenced by upwelling and shelf width. Marine Chem- istry, 95(3), 235-254. Retrieved from https://www.sciencedirect.com/ science/article/pii/S0304420304002506 doi: https://doi.org/10.1016/ j.marchem.2004.09.006</li> <li>Chase, Z., Strutton, P. G., &amp; Hales, B. (2007). Iron links river runoff and shelf width to phytoplankton biomass along the u.s. west coast. Geophysical Re- search Letters, 34(4). Retrieved from https://agupubs.onlinelibrary .wiley.com/doi/abs/10.1029/2006GL028069 doi: https://doi.org/10.1029/ 2006GL028069</li> </ul>
<ul> <li>685</li> <li>686</li> <li>687</li> <li>688</li> <li>690</li> <li>691</li> <li>692</li> <li>693</li> <li>694</li> <li>695</li> <li>696</li> <li>697</li> <li>698</li> <li>699</li> <li>700</li> <li>701</li> <li>702</li> <li>703</li> <li>704</li> <li>705</li> </ul>	<ul> <li>ical Oceanography, 38(1), 29 - 43. Retrieved from https://journals.ametsoc.org/view/journals/phoc/38/1/2007jp03671.1.xml doi: 10.1175/2007JPO3671.1</li> <li>Chappell, P., EV, A., KA, B., RM, B., JW, M., J, V., &amp; BD, J. (2019). Patterns of diatom diversity correlate with dissolved trace metal concentrations and longitudinal position in the northeast pacific coastal-offshore transition zone. Marine Ecology Progress Series, 609, 69-86. Retrieved from https://www.int-res.com/abstracts/meps/v609/p69-86/ doi: 10.3354/meps12810</li> <li>Chase, Z., Johnson, K. S., Elrod, V. A., Plant, J. N., Fitzwater, S. E., Pickell, L., &amp; Sakamoto, C. M. (2005). Manganese and iron distributions off central california influenced by upwelling and shelf width. Marine Chemistry, 95(3), 235-254. Retrieved from https://www.sciencedirect.com/science/article/pii/S0304420304002506 doi: https://doi.org/10.1016/j.marchem.2004.09.006</li> <li>Chase, Z., Strutton, P. G., &amp; Hales, B. (2007). Iron links river runoff and shelf width to phytoplankton biomass along the u.s. west coast. Geophysical Research Letters, 34(4). Retrieved from https://agupubs.onlinelibrary.wiley.com/doi/abs/10.1029/2006GL028069 doi: https://doi.org/10.1029/2006GL028069</li> <li>Chase, Z., van Geen, A., Kosro, P. M., Marra, J., &amp; Wheeler, P. A. (2002). Iron,</li> </ul>
685 686 687 690 691 692 693 694 695 696 697 696 699 700 701 702 703	<ul> <li>ical Oceanography, 38(1), 29 - 43. Retrieved from https://journals .ametsoc.org/view/journals/phoc/38/1/2007jpo3671.1.xml doi: 10.1175/2007JPO3671.1</li> <li>Chappell, P., EV, A., KA, B., RM, B., JW, M., J, V., &amp; BD, J. (2019). Pat- terns of diatom diversity correlate with dissolved trace metal concentra- tions and longitudinal position in the northeast pacific coastal-offshore transition zone. Marine Ecology Progress Series, 609, 69-86. Retrieved from https://www.int-res.com/abstracts/meps/v609/p69-86/ doi: 10.3354/meps12810</li> <li>Chase, Z., Johnson, K. S., Elrod, V. A., Plant, J. N., Fitzwater, S. E., Pickell, L., &amp; Sakamoto, C. M. (2005). Manganese and iron distributions off cen- tral california influenced by upwelling and shelf width. Marine Chem- istry, 95(3), 235-254. Retrieved from https://www.sciencedirect.com/ science/article/pii/S0304420304002506 doi: https://doi.org/10.1016/ j.marchem.2004.09.006</li> <li>Chase, Z., Strutton, P. G., &amp; Hales, B. (2007). Iron links river runoff and shelf width to phytoplankton biomass along the u.s. west coast. Geophysical Re- search Letters, 34 (4). Retrieved from https://agupubs.onlinelibrary .wiley.com/doi/abs/10.1029/2006GL028069 doi: https://doi.org/10.1029/ 2006GL028069</li> <li>Chase, Z., van Geen, A., Kosro, P. M., Marra, J., &amp; Wheeler, P. A. (2002). Iron, nutrient, and phytoplankton distributions in oregon coastal waters. Journal of</li> </ul>
<ul> <li>685</li> <li>686</li> <li>687</li> <li>688</li> <li>690</li> <li>691</li> <li>692</li> <li>693</li> <li>694</li> <li>695</li> <li>696</li> <li>697</li> <li>698</li> <li>699</li> <li>700</li> <li>701</li> <li>702</li> <li>703</li> <li>704</li> <li>705</li> <li>706</li> </ul>	<ul> <li>ical Oceanography, 38(1), 29 - 43. Retrieved from https://journals .ametsoc.org/view/journals/phoc/38/1/2007jpo3671.1.xml doi: 10.1175/2007JPO3671.1</li> <li>Chappell, P., EV, A., KA, B., RM, B., JW, M., J, V., &amp; BD, J. (2019). Pat- terns of diatom diversity correlate with dissolved trace metal concentra- tions and longitudinal position in the northeast pacific coastal-offshore transition zone. Marine Ecology Progress Series, 609, 69-86. Retrieved from https://www.int-res.com/abstracts/meps/v609/p69-86/ doi: 10.3354/meps12810</li> <li>Chase, Z., Johnson, K. S., Elrod, V. A., Plant, J. N., Fitzwater, S. E., Pickell, L., &amp; Sakamoto, C. M. (2005). Manganese and iron distributions off cen- tral california influenced by upwelling and shelf width. Marine Chem- istry, 95(3), 235-254. Retrieved from https://www.sciencedirect.com/ science/article/pii/S0304420304002506 doi: https://doi.org/10.1016/ j.marchem.2004.09.006</li> <li>Chase, Z., Strutton, P. G., &amp; Hales, B. (2007). Iron links river runoff and shelf width to phytoplankton biomass along the u.s. west coast. Geophysical Re- search Letters, 34 (4). Retrieved from https://agupubs.onlinelibrary .wiley.com/doi/abs/10.1029/2006GL028069 doi: https://doi.org/10.1029/ 2006GL028069</li> <li>Chase, Z., van Geen, A., Kosro, P. M., Marra, J., &amp; Wheeler, P. A. (2002). Iron, nutrient, and phytoplankton distributions in oregon coastal waters. Journal of Geophysical Research: Oceans, 107(C10), 38-1-38-17. Retrieved from https://</li> </ul>
<ul> <li>685</li> <li>687</li> <li>688</li> <li>689</li> <li>690</li> <li>691</li> <li>692</li> <li>693</li> <li>694</li> <li>695</li> <li>696</li> <li>697</li> <li>698</li> <li>699</li> <li>700</li> <li>701</li> <li>702</li> <li>703</li> <li>704</li> <li>705</li> <li>706</li> <li>707</li> </ul>	<ul> <li>ical Oceanography, 38(1), 29 - 43. Retrieved from https://journals .ametsoc.org/view/journals/phoc/38/1/2007jpo3671.1.xml doi: 10.1175/2007JPO3671.1</li> <li>Chappell, P., EV, A., KA, B., RM, B., JW, M., J, V., &amp; BD, J. (2019). Pat- terns of diatom diversity correlate with dissolved trace metal concentra- tions and longitudinal position in the northeast pacific coastal-offshore transition zone. Marine Ecology Progress Series, 609, 69-86. Retrieved from https://www.int-res.com/abstracts/meps/v609/p69-86/ doi: 10.3354/meps12810</li> <li>Chase, Z., Johnson, K. S., Elrod, V. A., Plant, J. N., Fitzwater, S. E., Pickell, L., &amp; Sakamoto, C. M. (2005). Manganese and iron distributions off cen- tral california influenced by upwelling and shelf width. Marine Chem- istry, 95(3), 235-254. Retrieved from https://www.sciencedirect.com/ science/article/pii/S0304420304002506 doi: https://doi.org/10.1016/ j.marchem.2004.09.006</li> <li>Chase, Z., Strutton, P. G., &amp; Hales, B. (2007). Iron links river runoff and shelf width to phytoplankton biomass along the u.s. west coast. Geophysical Re- search Letters, 34(4). Retrieved from https://agupubs.onlinelibrary .wiley.com/doi/abs/10.1029/2006GL028069 doi: https://doi.org/10.1029/ 2006GL028069</li> <li>Chase, Z., van Geen, A., Kosro, P. M., Marra, J., &amp; Wheeler, P. A. (2002). Iron, nutrient, and phytoplankton distributions in oregon coastal waters. Journal of Geophysical Research: Oceans, 107(C10), 38-1-38-17. Retrieved from https://</li> </ul>
<ul> <li>685</li> <li>686</li> <li>687</li> <li>688</li> <li>689</li> <li>690</li> <li>691</li> <li>692</li> <li>693</li> <li>694</li> <li>695</li> <li>696</li> <li>697</li> <li>698</li> <li>699</li> <li>700</li> <li>701</li> <li>702</li> <li>703</li> <li>704</li> <li>705</li> <li>706</li> <li>707</li> <li>708</li> </ul>	<ul> <li>ical Oceanography, 38(1), 29 - 43. Retrieved from https://journals.ametsoc.org/view/journals/phoc/38/1/2007jpo3671.1.xml doi: 10.1175/2007JPO3671.1</li> <li>Chappell, P., EV, A., KA, B., RM, B., JW, M., J, V., &amp; BD, J. (2019). Patterns of diatom diversity correlate with dissolved trace metal concentrations and longitudinal position in the northeast pacific coastal-offshore transition zone. Marine Ecology Progress Series, 609, 69-86. Retrieved from https://www.int-res.com/abstracts/meps/v609/p69-86/ doi: 10.3354/meps12810</li> <li>Chase, Z., Johnson, K. S., Elrod, V. A., Plant, J. N., Fitzwater, S. E., Pickell, L., &amp; Sakamoto, C. M. (2005). Manganese and iron distributions off central california influenced by upwelling and shelf width. Marine Chemistry, 95(3), 235-254. Retrieved from https://www.sciencedirect.com/science/article/pii/S0304420304002506 doi: https://doi.org/10.1016/j.marchem.2004.09.006</li> <li>Chase, Z., Strutton, P. G., &amp; Hales, B. (2007). Iron links river runoff and shelf width to phytoplankton biomass along the u.s. west coast. Geophysical Research Letters, 34(4). Retrieved from https://agupubs.onlinelibrary.wiley.com/doi/abs/10.1029/2006GL028069</li> <li>Chase, Z., van Geen, A., Kosro, P. M., Marra, J., &amp; Wheeler, P. A. (2002). Iron, nutrient, and phytoplankton distributions in oregon coastal waters. Journal of Geophysical Research: Oceans, 107(C10), 38-1-38-17. Retrieved from https://agupubs.onlinelibrary./agupubs.onlinelibrary.wiley.com/doi/abs/10.1029/2001JC000987 doi:</li> </ul>

712	2932. Retrieved from https://journals.ametsoc.org/view/journals/phoc/
713	51/9/JPO-D-20-0234.1.xml doi: 10.1175/JPO-D-20-0234.1
714	Conway, T. M., & John, S. G. (2014). Quantification of dissolved iron sources to the
715	north atlantic ocean. Nature, 511(7508), 212–215.
716	Conway, T. M., Palter, J. B., & de Souza, G. F. (2018). Gulf stream rings as a
717	source of iron to the north atlantic subtropical gyre [Journal Article]. Nature
718	Geoscience. Retrieved from https://doi.org/10.1038/s41561-018-0162-0
719	doi: 10.1038/s41561-018-0162-0
720	Cravatte, S., Kestenare, E., Marin, F., Dutrieux, P., & Firing, E. (2017). Subther-
721	mocline and intermediate zonal currents in the tropical pacific ocean: Paths
722	and vertical structure. Journal of Physical Oceanography, $47(9)$ , $2305-2324$ .
723	Dale, A. W., Nickelsen, L., Scholz, F., Hensen, C., Oschlies, A., & Wallmann, K.
724	(2015). A revised global estimate of dissolved iron fluxes from marine sedi-
725	ments. Global Biogeochemical Cycles, 29(5), 691–707.
726	Damien, P., Bianchi, D., McWilliams, J. C., Kessouri, F., Deutsch, C., Chen, R.,
727	& Renault, L. (2023). Enhanced biogeochemical cycling along the u.s. west
728	coast shelf. Global Biogeochemical Cycles, 37(1), e2022GB007572. Retrieved
729	from https://agupubs.onlinelibrary.wiley.com/doi/abs/10.1029/
730	2022 GB007572 (e2022 GB007572 2022 GB007572) doi: https://doi.org/10.1029/
731	2022 GB007572
732	Dauhajre, D. P., McWilliams, J. C., & Uchiyama, Y. (2017). Submesoscale coherent
733	structures on the continental shelf. Journal of Physical Oceanography, $47(12)$ ,
734	2949 - 2976.
735	Deutsch, C., Frenzel, H., McWilliams, J. C., Renault, L., Kessouri, F., Howard,
736	E., Yang, S. (2021). Biogeochemical variability in the california current
737	system. Progress in Oceanography, 196, 102565. Retrieved from https://
738	www.sciencedirect.com/science/article/pii/S0079661121000525 doi:
739	https://doi.org/10.1016/j.pocean.2021.102565
740	Dinniman, M. S., St-Laurent, P., Arrigo, K. R., Hofmann, E. E., & van Dijken,
741	G. L. (2020). Analysis of iron sources in antarctic continental shelf wa-
742	ters. Journal of Geophysical Research: Oceans, 125(5), e2019JC015736.
743	Retrieved from https://agupubs.onlinelibrary.wiley.com/doi/abs/
744	10.1029/2019JC015736 (e2019JC015736 2019JC015736) doi: https://doi.org/
745	10.1029/2019JC015736
746	Duce, R. A., & Tindale, N. W. (1991). Atmospheric transport of iron and its deposi-
747	tion in the ocean [Journal Article]. Limnology and Oceanography, $36(8)$ , 1715-
748	1726. Retrieved from http://dx.doi.org/10.4319/lo.1991.36.8.1715 doi:
749	10.4319/lo.1991.36.8.1715
750	Elrod, V. A., Berelson, W. M., Coale, K. H., & Johnson, K. S. (2004). The flux
751	of iron from continental shelf sediments: A missing source for global bud-
752	gets [Journal Article]. Geophysical Research Letters, 31(12), L12307. Re-
753	trieved from http://dx.doi.org/10.1029/2004GL020216 doi: 10.1029/
754	2004GL020216
755	Fennel, K., & Testa, J. M. (2019). Biogeochemical controls on coastal hypoxia. An-
756	nual Review of Marine Science, 11(1), 105-130. Retrieved from https://doi
757	.org/10.1146/annurev-marine-010318-095138 (PMID: 29889612) doi: 10
758	.1146/annurev-marine-010318-095138
759	Fiechter, J., & Moore, A. M. (2012). Iron limitation impact on eddy-induced ecosys-
760	tem variability in the coastal gulf of alaska. Journal of Marine Systems, $92(1)$ ,
761	1-15. Retrieved from https://www.sciencedirect.com/science/article/
762	pii/S0924796311002168 doi: https://doi.org/10.1016/j.jmarsys.2011.09.012
763	Firme, G. F., Rue, E. L., Weeks, D. A., Bruland, K. W., & Hutchins, D. A.
764	(2003). Spatial and temporal variability in phytoplankton iron limitation
765	along the california coast and consequences for si, n, and c biogeochem-
766	istry. Global Biogeochemical Cycles, 17(1). Retrieved from https://

767	agupubs.onlinelibrary.wiley.com/doi/abs/10.1029/2001GB001824 doi:
768	https://doi.org/10.1029/2001GB001824
769	Fitzsimmons, J. N., Boyle, E. A., & Jenkins, W. J. (2014). Distal transport of
770	dissolved hydrothermal iron in the deep south pacific ocean [Journal Article].
771	Proceedings of the National Academy of Sciences, 111(47), 16654-16661. Re-
772	trieved from http://www.pnas.org/content/111/47/16654.abstract doi:
773	10.1073/pnas.1418778111
774	Frenger, I., Bianchi, D., Stührenberg, C., Oschlies, A., Dunne, J., Deutsch, C.,
775	Schütte, F. (2018). Biogeochemical role of subsurface coherent eddies
776	in the ocean: Tracer cannonballs, hypoxic storms, and microbial stewpots?
777	Global Biogeochemical Cycles, 32(2), 226-249. Retrieved from https://
778	agupubs.onlinelibrary.wiley.com/doi/abs/10.1002/2017GB005743 doi: https://doi.org/10.1002/2017GB005743
779	Hawco, N. J., Barone, B., Church, M. J., Babcock-Adams, L., Repeta, D. J.,
780	Wear, E. K., John, S. G. (2021). Iron depletion in the deep chloro-
781 782	phyll maximum: Mesoscale eddies as natural iron fertilization experi-
783	ments. Global Biogeochemical Cycles, 35(12), e2021GB007112. Retrieved
784	from https://agupubs.onlinelibrary.wiley.com/doi/abs/10.1029/
785	2021GB007112 (e2021GB007112 2021GB007112) doi: https://doi.org/10.1029/
786	2021GB007112
787	Hogle, S. L., Dupont, C. L., Hopkinson, B. M., King, A. L., Buck, K. N., Roe, K. L.,
788	Barbeau, K. A. (2018). Pervasive iron limitation at subsurface chlorophyll
789	maxima of the california current. Proceedings of the National Academy of Sci-
790	ences, 115(52), 13300-13305. Retrieved from https://www.pnas.org/doi/
791	abs/10.1073/pnas.1813192115 doi: 10.1073/pnas.1813192115
792	Honeyman, B. D., Balistrieri, L. S., & Murray, J. W. (1988). Oceanic trace metal
793	scavenging: the importance of particle concentration [Journal Article]. Deep
794	Sea Research Part A. Oceanographic Research Papers, 35(2), 227-246. Re-
795	trieved from http://www.sciencedirect.com/science/article/pii/
796	0198014988900386 doi: http://dx.doi.org/10.1016/0198-0149(88)90038-6
797	Jersild, A., Delawalla, S., & Ito, T. (2021). Mesoscale eddies regulate sea-
798	sonal iron supply and carbon drawdown in the drake passage. Geophysi-
799	cal Research Letters, 48(24), e2021GL096020. Retrieved from https://
800	agupubs.onlinelibrary.wiley.com/doi/abs/10.1029/2021GL096020
801	(e2021GL096020 2021GL096020) doi: https://doi.org/10.1029/2021GL096020 Liekalla T. D. An Z. S. Anderson K. K. Baken A. B. Bargametti C. Brocka
802	Jickells, T. D., An, Z. S., Andersen, K. K., Baker, A. R., Bergametti, G., Brooks, N., Torres, R. (2005). Global iron connections between desert dust, ocean
803	biogeochemistry, and climate [Journal Article]. Science, 308(5718), 67-71. doi:
804 805	10.1126/science. $1105959$
806	John, S. G., Mendez, J., Moffett, J., & Adkins, J. (2012). The flux of iron and
807	iron isotopes from san pedro basin sediments. <i>Geochimica et Cosmochim</i> -
808	ica Acta, 93, 14-29. Retrieved from https://www.sciencedirect.com/
809	science/article/pii/S0016703712003547 doi: https://doi.org/10.1016/
810	j.gca.2012.06.003
811	Johnson, K. S., Chavez, F. P., & Friederich, G. E. (1999). Continental-shelf sediment
812	as a primary source of iron for coastal phytoplankton [Journal Article]. Nature,
813	398(6729), 697-700. Retrieved from http://dx.doi.org/10.1038/19511
814	Johnson, K. S., Elrod, V. A., Fitzwater, S. E., Plant, J. N., Chavez, F. P., Tanner,
815	S. J., Karl, D. M. (2003). Surface ocean-lower atmosphere interactions
816	in the northeast pacific ocean gyre: Aerosols, iron, and the ecosystem re-
817	sponse. Global Biogeochemical Cycles, 17(2). Retrieved from https://
818	agupubs.onlinelibrary.wiley.com/doi/abs/10.1029/2002GB002004 doi:
819	https://doi.org/10.1029/2002GB002004
820	Keith Johnson, W., Miller, L. A., Sutherland, N. E., & Wong, C. (2005). Iron trans-
821	port by mesoscale haida eddies in the gulf of alaska. Deep Sea Research Part

822	II: Topical Studies in Oceanography, 52(7), 933-953. Retrieved from https://
823	www.sciencedirect.com/science/article/pii/S0967064505000263 (Haida
824	Eddies: Mesoscale Transport in the Northeast Pacific) doi: https://doi.org/10
825	.1016/j.dsr2.2004.08.017
826	Kessouri, F., Bianchi, D., Renault, L., McWilliams, J. C., Frenzel, H., & Deutsch,
827	C. A. (2020). Submesoscale currents modulate the seasonal cycle of nu-
828	trients and productivity in the california current system. Global Bio-
829	geochemical Cycles, 34(10), e2020GB006578. Retrieved from https://
830	agupubs.onlinelibrary.wiley.com/doi/abs/10.1029/2020GB006578
831	(e2020GB006578 10.1029/2020GB006578) doi: https://doi.org/10.1029/
832	2020GB006578
833	Kessouri, F., McWilliams, C. J., Deutsch, C., Renault, L., Frenzel, H., Bianchi,
834	D., & Molemaker, J. (2022). ROMS-BEC oceanic physical and biogeochem-
835	ical model code for the Southern California Current System V2020. Zen-
836	odo. Retrieved from https://doi.org/10.5281/zenodo.6886319 doi:
837	10.5281/zenodo.6886319
838	King, A. L., & Barbeau, K. (2007). Evidence for phytoplankton iron limitation in
839	the southern california current system. Marine Ecology Progress Series, 342,
840	91-103. Retrieved from https://www.int-res.com/abstracts/meps/v342/
841	p91-103/ doi: 10.3354/meps342091
842	King, A. L., & Barbeau, K. A. (2011). Dissolved iron and macronutrient distri-
843	butions in the southern california current system. Journal of Geophysical Re-
844	search: Oceans, 116(C3). Retrieved from https://agupubs.onlinelibrary
845	.wiley.com/doi/abs/10.1029/2010JC006324 doi: https://doi.org/10.1029/
846	2010JC006324
847	Krachler, R., & Krachler, R. F. (2021, Jul 20). Northern high-latitude organic soils
848	as a vital source of river-borne dissolved iron to the ocean. Environmental Sci-
849	ence & Technology, 55(14), 9672-9690. Retrieved from https://doi.org/10
850	.1021/acs.est.1c01439 doi: 10.1021/acs.est.1c01439
851	Kwiatkowski, L., Torres, O., Bopp, L., Aumont, O., Chamberlain, M., Christian,
852	J. R., Ziehn, T. (2020). Twenty-first century ocean warming, acidifi-
853	cation, deoxygenation, and upper-ocean nutrient and primary production
854	decline from cmip6 model projections. Biogeosciences, 17(13), 3439–3470.
855	Retrieved from https://bg.copernicus.org/articles/17/3439/2020/ doi:
856	10.5194/bg-17-3439-2020
857	Lam, P. J., Bishop, J. K. B., Henning, C. C., Marcus, M. A., Waychunas, G. A.,
858	& Fung, I. Y. (2006). Wintertime phytoplankton bloom in the subarctic
859	pacific supported by continental margin iron. Global Biogeochemical Cycles,
860	20(1). Retrieved from https://agupubs.onlinelibrary.wiley.com/doi/
861	abs/10.1029/2005GB002557 doi: https://doi.org/10.1029/2005GB002557
862	Lam, P. J., Heller, M. I., Lerner, P. E., Moffett, J. W., & Buck, K. N. (2020,
863	Jul 16). Unexpected source and transport of iron from the deep peru
864	margin. ACS Earth and Space Chemistry, 4(7), 977-992. Retrieved
865	from https://doi.org/10.1021/acsearthspacechem.0c00066 doi:
866	10.1021/acsearthspacechem.0c00066
867	Laruelle, G. G., Dürr, H. H., Lauerwald, R., Hartmann, J., Slomp, C. P., Goossens,
868	N., & Regnier, P. A. G. (2013). Global multi-scale segmentation of con-
869	tinental and coastal waters from the watersheds to the continental mar-
870	gins. Hydrology and Earth System Sciences, 17(5), 2029–2051. Retrieved
871	from https://hess.copernicus.org/articles/17/2029/2013/ doi:
872	10.5194/hess-17-2029-2013
873	Lee, MM., & Coward, A. (2003). Eddy mass transport for the southern ocean
874	in an eddy-permitting global ocean model. Ocean Modelling, 5(3), 249-266.
875	Retrieved from https://www.sciencedirect.com/science/article/pii/
876	S1463500302000446 doi: https://doi.org/10.1016/S1463-5003(02)00044-6

877	Liu, T., Krisch, S., Xie, R. C., Hopwood, M. J., Dengler, M., & Achterberg,
878	E. P. (2022). Sediment release in the benguela upwelling system dom-
879	inates trace metal input to the shelf and eastern south atlantic ocean.
880	Global Biogeochemical Cycles, 36(9), e2022 GB007466. Retrieved from
881	https://agupubs.onlinelibrary.wiley.com/doi/abs/10.1029/
882	2022GB007466 (e $2022GB007466$ 2022GB007466) doi: https://doi.org/10.1029/
883	2022 GB007466
884	Liu, X., & Millero, F. J. (2002). The solubility of iron in seawater [Journal Article].
885	Marine Chemistry, 77(1), 43-54. Retrieved from http://www.sciencedirect
886	.com/science/article/pii/S0304420301000743 doi: http://dx.doi.org/10
887	.1016/S0304-4203(01)00074-3
888	Lovecchio, E., Gruber, N., Münnich, M., & Frenger, I. (2022). On the processes sus-
889	taining biological production in the offshore propagating eddies of the northern
890	canary upwelling system. Journal of Geophysical Research: Oceans, 127(2),
891	e2021JC017691. Retrieved from https://agupubs.onlinelibrary.wiley
892	.com/doi/abs/10.1029/2021JC017691 (e2021JC017691 2021JC017691) doi:
893	https://doi.org/10.1029/2021JC017691
894	Mahowald, N. M., Baker, A. R., Bergametti, G., Brooks, N., Duce, R. A., Jick-
895	ells, T. D., Tegen, I. (2005). Atmospheric global dust cycle and iron
896	inputs to the ocean [Journal Article]. Global Biogeochemical Cycles, $19(4)$ ,
897	n/a-n/a. Retrieved from http://dx.doi.org/10.1029/2004GB002402 doi:
898	10.1029/2004 GB002402
899	McCoy, D., Bianchi, D., & Stewart, A. L. (2020). Global observations of subme-
900	soscale coherent vortices in the ocean. Progress in Oceanography, 189, 102452.
901	Retrieved from https://www.sciencedirect.com/science/article/pii/
902	S0079661120301890 doi: https://doi.org/10.1016/j.pocean.2020.102452
903	McWilliams, J. C. (1985). Submesoscale, coherent vortices in the ocean. <i>Reviews of</i>
904	Geophysics, 23(2), 165-182.
905	McWilliams, J. C. (2016). Submesoscale currents in the ocean. Proceedings of the
906	Royal Society A: Mathematical, Physical and Engineering Sciences, 472(2189),
907	20160117.
908	Messié, M., & Chavez, F. P. (2015). Seasonal regulation of primary production in
909	eastern boundary upwelling systems. Progress in Oceanography, 134, 1–18.
910	Misumi, K., Nishioka, J., Obata, H., Tsumune, D., Tsubono, T., Long, M. C.,
911	Moore, J. K. (2021). Slowly sinking particles underlie dissolved iron transport
912	across the pacific ocean. <i>Global Biogeochemical Cycles</i> , 35(4), e2020GB006823.
913	Retrieved from https://agupubs.onlinelibrary.wiley.com/doi/abs/ 10.1029/2020GB006823 (e2020GB006823 2020GB006823) doi: https://
914	10.1029/2020GB006823 (e2020GB006823 2020GB006823) doi: https:// doi.org/10.1029/2020GB006823
915	
916	Moffett, J. W., & Boiteau, R. M. (2024). Metal organic complexation in sea- water: Historical background and future directions. Annual Review of Ma-
917	rine Science, 16(1), null. Retrieved from https://doi.org/10.1146/
918	annurev-marine-033023-083652 (PMID: 37722713) doi: 10.1146/
919 920	annurev-marine-033023-083652
920	Molemaker, M. J., McWilliams, J. C., & Dewar, W. K. (2015). Submesoscale in-
921	stability and generation of mesoscale anticyclones near a separation of the
923	california undercurrent. Journal of Physical Oceanography, 45(3), 613–629.
924	Moore, C. M., Mills, M. M., Arrigo, K. R., Berman-Frank, I., Bopp, L., Boyd,
925	P. W., Ulloa, O. (2013). Processes and patterns of oceanic nutrient limita-
926	tion [Journal Article]. Nature Geosci, 6(9), 701-710. Retrieved from http://
927	dx.doi.org/10.1038/ngeo1765 doi: 10.1038/ngeo1765http://www.nature
928	.com/ngeo/journal/v6/n9/abs/ngeo1765.html#supplementary-information
929	Moore, J. K., & Abbott, M. R. (2000). Phytoplankton chlorophyll distribu-
930	tions and primary production in the southern ocean. Journal of Geophys-
931	ical Research: Oceans, 105(C12), 28709-28722. Retrieved from https://

932	agupubs.onlinelibrary.wiley.com/doi/abs/10.1029/1999JC000043 doi:
933	https://doi.org/10.1029/1999JC000043
934	Moore, J. K., & Braucher, O. (2008). Sedimentary and mineral dust sources of
935	dissolved iron to the world ocean [Journal Article]. $Biogeosciences, 5(3), 631$ -
936	656. Retrieved from https://www.biogeosciences.net/5/631/2008/ doi: 10
937	.5194/bg-5-631-2008
938	Moore, J. K., Doney, S. C., & Lindsay, K. (2004). Upper ocean ecosystem dy-
939	namics and iron cycling in a global three-dimensional model [Journal Ar-
940	ticle]. Global Biogeochemical Cycles, 18(4). Retrieved from https://
941	agupubs.onlinelibrary.wiley.com/doi/abs/10.1029/2004GB002220 doi:
942	doi:10.1029/2004GB002220
943	Pelland, N. A., Eriksen, C. C., & Lee, C. M. (2013). Subthermocline eddies over
944	the washington continental slope as observed by seagliders, 2003–09. Journal of Physical Ocean arraphy $12(10)$ , 2025, 2053
945	of Physical Oceanography, 43(10), 2025–2053. Person, R., Vancoppenolle, M., Aumont, O., & Malsang, M. (2021). Continental
946	Person, R., Vancoppenolle, M., Aumont, O., & Malsang, M. (2021). Continental and sea ice iron sources fertilize the southern ocean in synergy. <i>Geophys</i> -
947	ical Research Letters, 48(23), e2021GL094761. Retrieved from https://
948 949	agupubs.onlinelibrary.wiley.com/doi/abs/10.1029/2021GL094761
950	(e2021GL094761 2021GL094761) doi: https://doi.org/10.1029/2021GL094761
951	Pierce, S., Smith, R., Kosro, P., Barth, J., & Wilson, C. (2000). Continuity of the
952	poleward undercurrent along the eastern boundary of the mid-latitude north
953	pacific. Deep Sea Research Part II: Topical Studies in Oceanography, 47(5-6),
954	811-829.
955	Rapp, I., Schlosser, C., Browning, T. J., Wolf, F., Le Moigne, F. A. C., Gled-
956	hill, M., & Achterberg, E. P. (2020). El niño-driven oxygenation im-
957	pacts peruvian shelf iron supply to the south pacific ocean. Geophysi-
958	cal Research Letters, 47(7), e2019GL086631. Retrieved from https://
959	agupubs.onlinelibrary.wiley.com/doi/abs/10.1029/2019GL086631
960	$(e2019GL086631 \ 2019GL086631) \ doi: \ https://doi.org/10.1029/2019GL086631$
961	Renault, L., McWilliams, J. C., Kessouri, F., Jousse, A., Frenzel, H., Chen, R., &
962	Deutsch, C. (2021). Evaluation of high-resolution atmospheric and oceanic
963	simulations of the california current system. Progress in Oceanography, 195,
964	102564. Retrieved from https://www.sciencedirect.com/science/article/
965	pii/S0079661121000513 doi: https://doi.org/10.1016/j.pocean.2021.102564
966	Resing, J. A., Sedwick, P. N., German, C. R., Jenkins, W. J., Moffett, J. W., Sohst,
967	B. M., & Tagliabue, A. (2015). Basin-scale transport of hydrothermal dissolved metals across the south pacific ocean [Journal Article]. <i>Nature</i> , 523(7559),
968	metals across the south pacific ocean [Journal Article]. Nature, 523(7559), 200-203. Retrieved from http://dx.doi.org/10.1038/nature14577 doi:
969 970	10.1038/nature14577
	Richon, C., Aumont, O., & Tagliabue, A. (2020). Prey stoichiometry drives iron
971 972	recycling by zooplankton in the global ocean. Frontiers in Marine Science, 7,
973	451. Retrieved from https://www.frontiersin.org/article/10.3389/fmars
974	.2020.00451 doi: 10.3389/fmars.2020.00451
975	Robinson, D., Pham, A. L., Yousavich, D. J., Janssen, F., Wenzhöfer, F., Arrington,
976	E. C., others (2022). Iron "ore" nothing: Benthic iron fluxes from the
977	oxygen-deficient santa barbara basin enhance phytoplankton productivity in
978	surface waters. Biogeosciences Discussions, 1–36.
979	Scholz, F., Löscher, C. R., Fiskal, A., Sommer, S., Hensen, C., Lomnitz, U., oth-
980	ers (2016). Nitrate-dependent iron oxidation limits iron transport in anoxic
981	ocean regions. Earth and Planetary Science Letters, 454, 272–281.
982	Severmann, S., McManus, J., Berelson, W. M., & Hammond, D. E. (2010). The
983	continental shelf benthic iron flux and its isotope composition [Journal Arti-
984	cle]. Geochimica et Cosmochimica Acta, 74(14), 3984-4004. Retrieved from
985	http://www.sciencedirect.com/science/article/pii/S0016703710002073
986	doi: http://dx.doi.org/10.1016/j.gca.2010.04.022

987	Shchepetkin, A. F. (2015). An adaptive, courant-number-dependent implicit scheme
988	for vertical advection in oceanic modeling. Ocean Modelling, 91, 38-69. Re-
989	trieved from https://www.sciencedirect.com/science/article/pii/
990	S1463500315000530 doi: https://doi.org/10.1016/j.ocemod.2015.03.006
991	Shchepetkin, A. F., & McWilliams, J. C. (2005). The regional oceanic modeling
992	system (roms): a split-explicit, free-surface, topography-following-coordinate
	oceanic model. Ocean Modelling, 9(4), 347-404. Retrieved from https://
993	www.sciencedirect.com/science/article/pii/S1463500304000484 doi:
994	https://doi.org/10.1016/j.ocemod.2004.08.002
995	
996	Siedlecki, S. A., Mahadevan, A., & Archer, D. E. (2012). Mechanism for export of
997	sediment-derived iron in an upwelling regime. Geophysical Research Letters,
998	39(3). Retrieved from https://agupubs.onlinelibrary.wiley.com/doi/
999	abs/10.1029/2011GL050366 doi: https://doi.org/10.1029/2011GL050366
1000	St-Laurent, P., Yager, P. L., Sherrell, R. M., Oliver, H., Dinniman, M. S., &
1001	Stammerjohn, S. E. (2019). Modeling the seasonal cycle of iron and
1002	carbon fluxes in the amundsen sea polynya, antarctica. Journal of Geo-
1003	physical Research: Oceans, 124(3), 1544-1565. Retrieved from https://
1004	agupubs.onlinelibrary.wiley.com/doi/abs/10.1029/2018JC014773 doi:
1005	https://doi.org/10.1029/2018JC014773
1006	St-Laurent, P., Yager, P. L., Sherrell, R. M., Stammerjohn, S. E., & Dinniman,
1007	M. S. (2017). Pathways and supply of dissolved iron in the amundsen sea
1008	(antarctica). Journal of Geophysical Research: Oceans, 122(9), 7135-7162.
1009	Retrieved from https://agupubs.onlinelibrary.wiley.com/doi/abs/
1010	10.1002/2017JC013162 doi: https://doi.org/10.1002/2017JC013162
1011	Tagliabue, A., Aumont, O., DeAth, R., Dunne, J. P., Dutkiewicz, S., Galbraith,
1012	E., Yool, A. (2016). How well do global ocean biogeochemistry models
1013	simulate dissolved iron distributions? [Journal Article]. Global Biogeochem-
1014	<i>ical Cycles</i> , 30(2), 149-174. Retrieved from http://dx.doi.org/10.1002/
1015	<b>2015GB005289</b> doi: 10.1002/2015GB005289
1016	Tagliabue, A., Barrier, N., Du Pontavice, H., Kwiatkowski, L., Aumont, O., Bopp,
1017	L., Maury, O. (2020). An iron cycle cascade governs the response of equa-
1018	torial pacific ecosystems to climate change. Global Change Biology, $26(11)$ ,
1019	6168-6179. Retrieved from https://onlinelibrary.wiley.com/doi/abs/
1020	10.1111/gcb.15316 doi: https://doi.org/10.1111/gcb.15316
1021	Tagliabue, A., Bopp, L., Dutay, JC., Bowie, A. R., Chever, F., Jean-Baptiste,
1022	P., Jeandel, C. (2010). Hydrothermal contribution to the oceanic dis-
1023	solved iron inventory [Journal Article]. Nature Geosci, 3(4), 252-256. Re-
1024	trieved from {http://www.nature.com/ngeo/journal/v3/n4/suppinfo/
1025	ngeo818_S1.html} doi: http://dx.doi.org/10.1038/ngeo818
1026	Tagliabue, A., Bowie, A. R., Boyd, P. W., Buck, K. N., Johnson, K. S., & Saito,
1027	M. A. (2017). The integral role of iron in ocean biogeochemistry [Journal Arti-
1028	cle]. Nature, 543(7643), 51-59. Retrieved from http://dx.doi.org/10.1038/
1029	nature21058 doi: 10.1038/nature21058
1030	Tagliabue, A., Bowie, A. R., DeVries, T., Ellwood, M. J., Landing, W. M., Milne,
1031	A., Boyd, P. W. (2019, Oct 31). The interplay between regeneration and
1032	scavenging fluxes drives ocean iron cycling. Nature Communications, $10(1)$ ,
1032	4960. Retrieved from https://doi.org/10.1038/s41467-019-12775-5 doi:
1033	10.1038/s41467-019-12775-5
	Tagliabue, A., Sallee, JB., Bowie, A. R., Levy, M., Swart, S., & Boyd, P. W.
1035	(2014). Surface-water iron supplies in the southern ocean sustained by deep
1036	winter mixing [Journal Article]. Nature Geosci, 7(4), 314-320. Retrieved
1037	from http://dx.doi.org/10.1038/ngeo2101 doi: 10.1038/ngeo2101http://
1038	www.nature.com/ngeo/journal/v7/n4/abs/ngeo2101.html#supplementary
1039	-information
1040	Tagliabue, A., Williams, R. G., Rogan, N., Achterberg, E. P., & Boyd, P. W. (2014).
1041	ragnabut, $n$ , $w$ mano, $n$ , $0$ , $n$ gain, $n$ , $n$ cutter berg, $D$ , $1$ , $\infty$ D0y0, $1$ . $W$ . (2014).

1042	A ventilation-based framework to explain the regeneration-scavenging bal-
1043	ance of iron in the ocean. $Geophysical Research Letters, 41(20), 7227-7236.$
1044	Retrieved from https://agupubs.onlinelibrary.wiley.com/doi/abs/
1045	10.1002/2014GL061066 doi: https://doi.org/10.1002/2014GL061066
1046	Thomson, R. E., & Krassovski, M. V. (2010). Poleward reach of the california
1047	undercurrent extension. Journal of Geophysical Research: Oceans, 115(C9).
1048	Retrieved from https://agupubs.onlinelibrary.wiley.com/doi/abs/
1049	10.1029/2010JC006280 doi: https://doi.org/10.1029/2010JC006280
1050	Till, C. P., Solomon, J. R., Cohen, N. R., Lampe, R. H., Marchetti, A., Coale,
1051	T. H., & Bruland, K. W. (2019). The iron limitation mosaic in the cal-
1052	ifornia current system: Factors governing fe availability in the shelf/near-
1053	shelf region. Limnology and Oceanography, 64(1), 109-123. Retrieved from
1054	https://aslopubs.onlinelibrary.wiley.com/doi/abs/10.1002/lno.11022
1055	doi: https://doi.org/10.1002/lno.11022
1056	Uchida, T., Balwada, D., P. Abernathey, R., A. McKinley, G., K. Smith, S., & Lévy,
1057	M. (2020). Vertical eddy iron fluxes support primary production in the open
1058	southern ocean. Nature Communications, 11(1), 1125.
1059	van den Berg, C. M. G. (1995). Evidence for organic complexation of iron in sea-
1060	water [Journal Article]. Marine Chemistry, 50(1), 139-157. Retrieved from
1061	http://www.sciencedirect.com/science/article/pii/030442039500032M
1062	doi: http://dx.doi.org/10.1016/0304-4203(95)00032-M
1063	Vieira, L. H., Krisch, S., Hopwood, M. J., Beck, A. J., Scholten, J., Liebetrau, V.,
1064	& Achterberg, E. P. (2020, Jan 28). Unprecedented fe delivery from the
1065	congo river margin to the south atlantic gyre. Nature Communications, 11(1),
1066	556. Retrieved from https://doi.org/10.1038/s41467-019-14255-2 doi:
1067	10.1038/s41467-019-14255-2
1068	Wallmann, K., José, Y. S., Hopwood, M. J., Somes, C. J., Dale, A. W., Scholz, F.,
1069	Oschlies, A. (2022, May 01). Biogeochemical feedbacks may amplify on-
1070	going and future ocean deoxygenation: a case study from the peruvian oxygen
1071	minimum zone. Biogeochemistry, 159(1), 45-67. Retrieved from https://
1072	doi.org/10.1007/s10533-022-00908-w doi: 10.1007/s10533-022-00908-w
1073	Wanninkhof, R. (1992). Relationship between wind speed and gas exchange over
1074	the ocean. Journal of Geophysical Research: Oceans, 97(C5), 7373-7382.
1075	Retrieved from https://agupubs.onlinelibrary.wiley.com/doi/abs/
1076	10.1029/92JC00188 doi: https://doi.org/10.1029/92JC00188
1077	Weber, T., John, S., Tagliabue, A., & DeVries, T. (2018). Biological uptake and re-
1078	versible scavenging of zinc in the global ocean. Science, 361 (6397), 72-76. Re-
1079	trieved from https://www.science.org/doi/abs/10.1126/science.aap8532
1080	doi: 10.1126/science.aap8532
1081	Wetz, M. S., Hales, B., Chase, Z., Wheeler, P. A., & Whitney, M. M. (2006). River-
1082	ine input of macronutrients, iron, and organic matter to the coastal ocean
1083	off oregon, u.s.a., during the winter. Limnology and Oceanography, 51(5),
1084	2221-2231. Retrieved from https://aslopubs.onlinelibrary.wiley.com/
1085	doi/abs/10.4319/lo.2006.51.5.2221 doi: https://doi.org/10.4319/
1086	lo.2006.51.5.2221
1000	Wong, K. H., Nishioka, J., Kim, T., & Obata, H. (2022). Long-range lateral trans-
1088	port of dissolved manganese and iron in the subarctic pacific. Journal of Geo-
1089	physical Research: Oceans, 127(2), e2021JC017652. Retrieved from https://
1090	agupubs.onlinelibrary.wiley.com/doi/abs/10.1029/2021JC017652
1091	(e2021JC017652 2021JC017652) doi: https://doi.org/10.1029/2021JC017652

Figure 1.

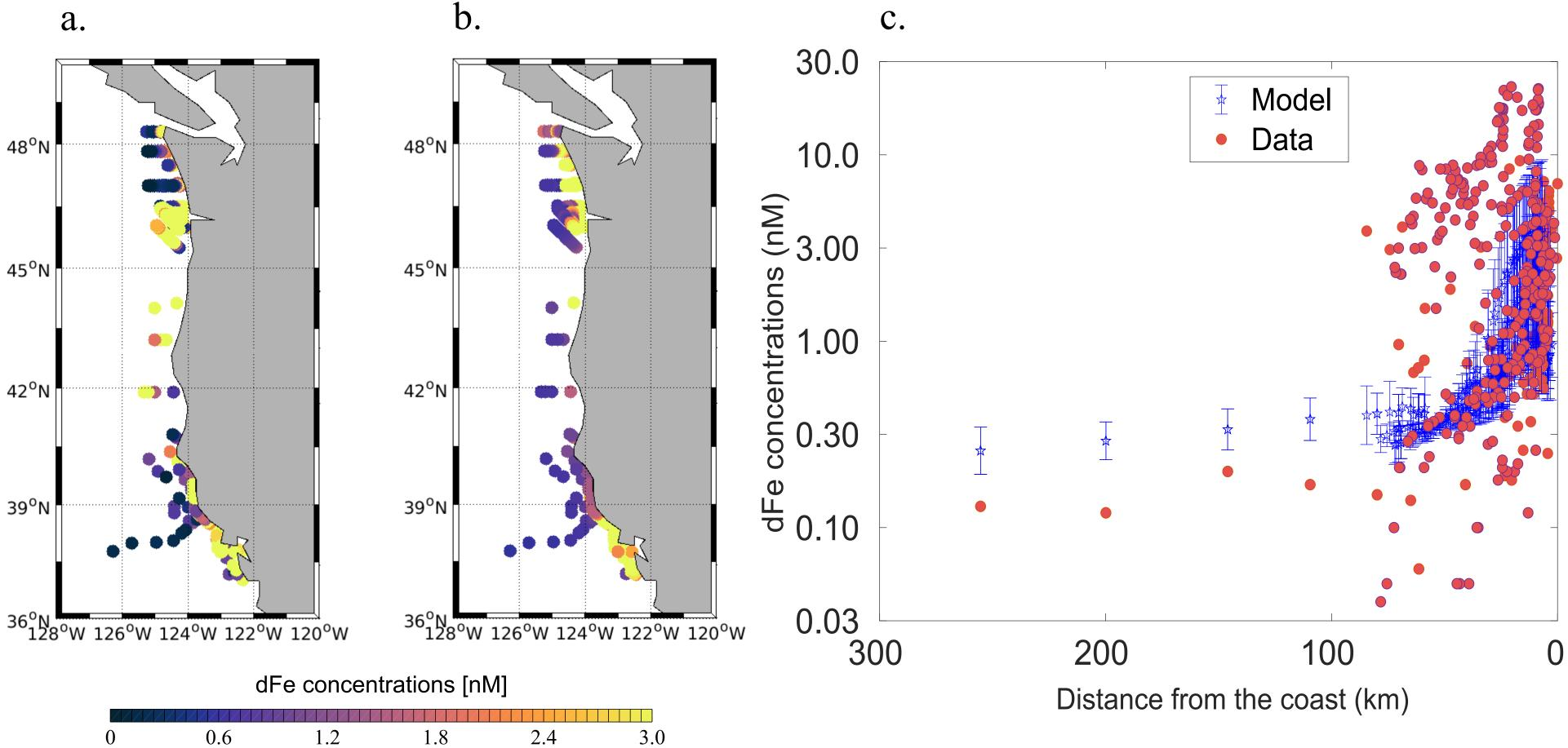


Figure 2.

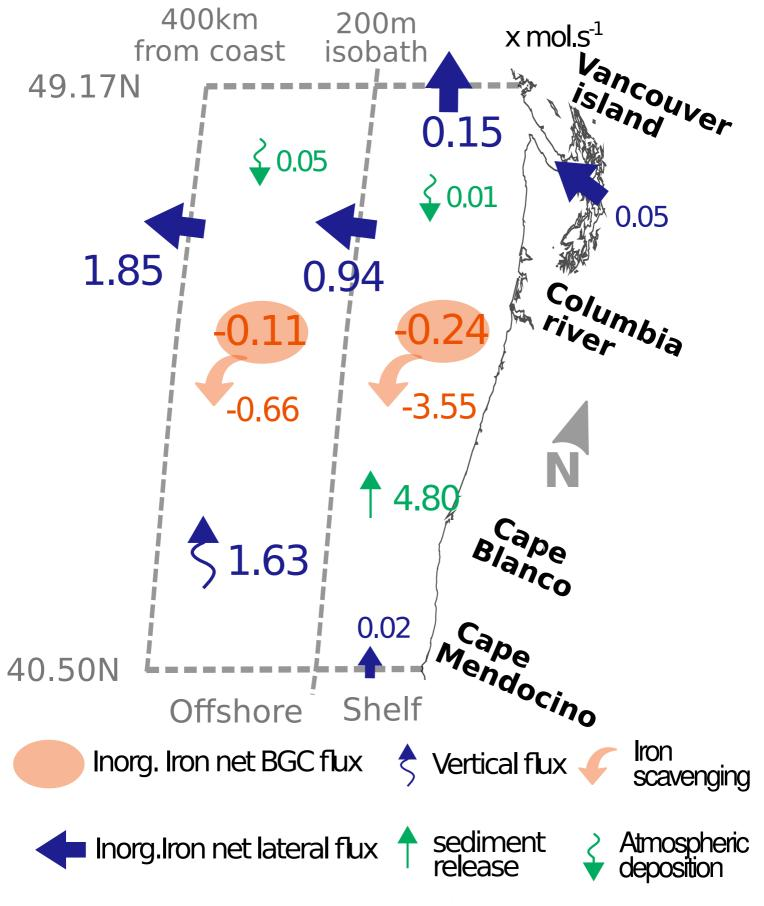


Figure 3.

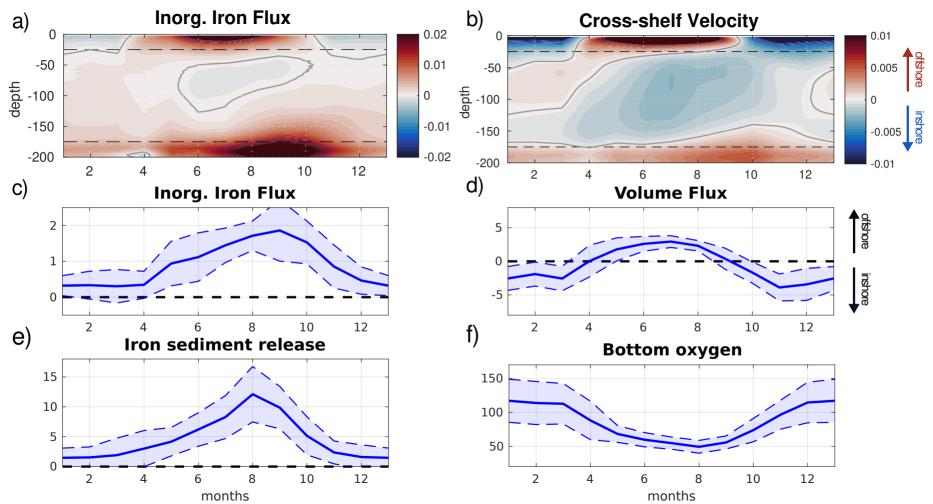


Figure 4.

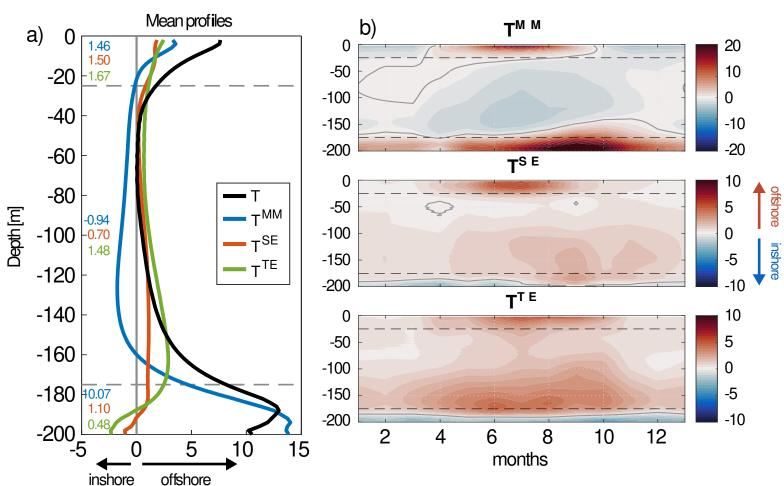


Figure 5.

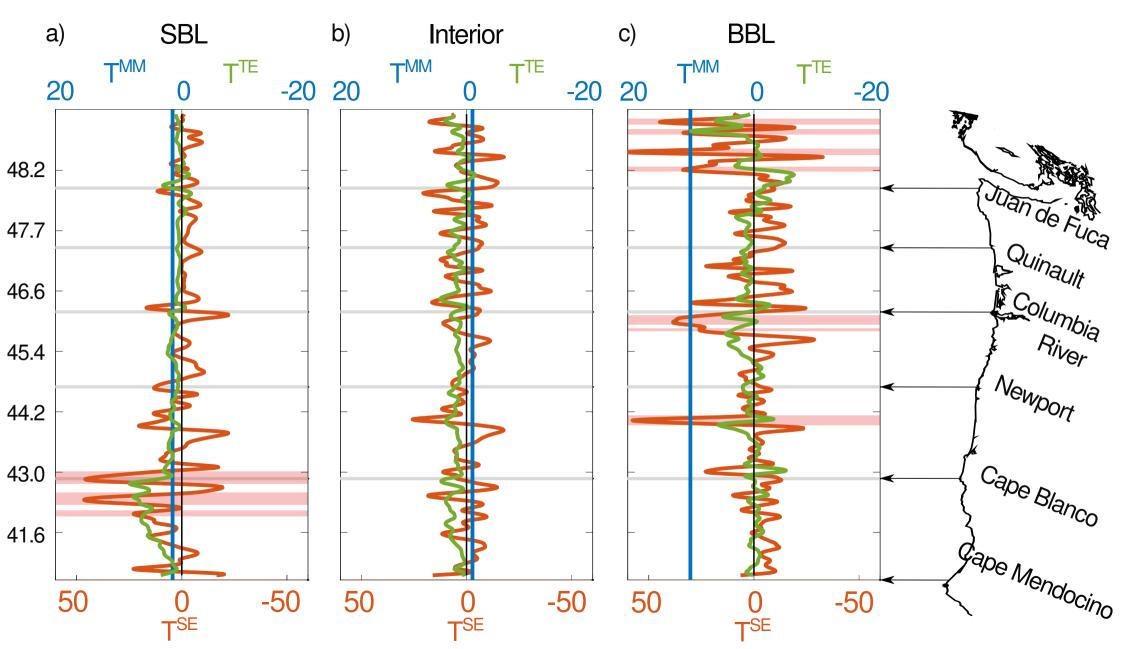
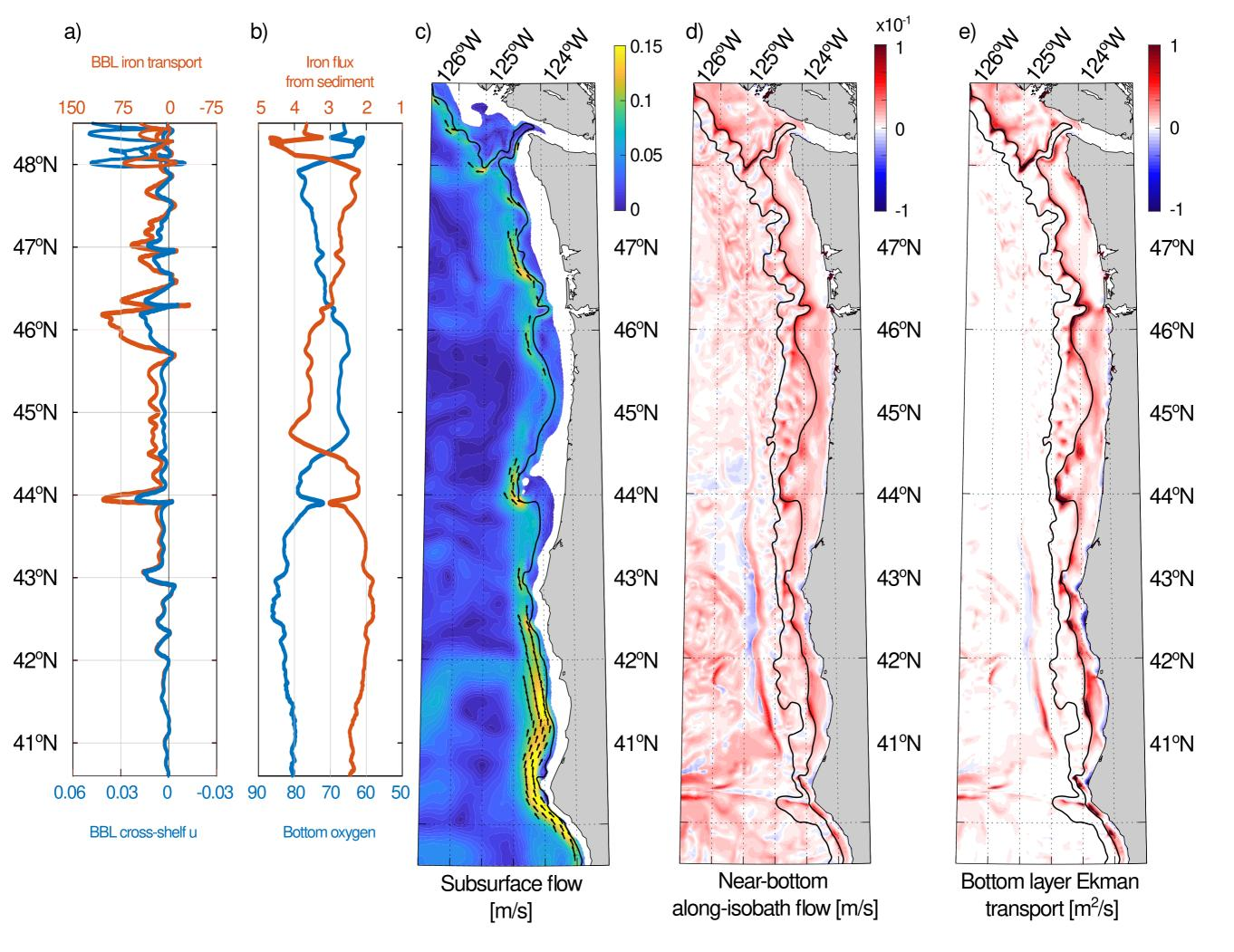


Figure 6.



# Supporting Information for "" The shelf-to-basin transport of iron from the Northern U.S West Coast to the Pacific Ocean"

Anh Le-Duy Pham<sup>1\*</sup>, Pierre Damien<sup>1\*</sup>, Daniel McCoy<sup>1</sup>, Matthew Mar<sup>1</sup>,

Fayçal Kessouri<sup>2</sup>, James C McWilliams<sup>1</sup>, James Moffett<sup>3</sup>, Daniele Bianchi<sup>1</sup>

<sup>1</sup>Department of Atmospheric and Oceanic Sciences, University of California Los Angeles, Los Angeles, CA, USA

 $^2 \mathrm{Southern}$ California Coastal Water Research Project

 $^{3}\mathrm{Department}$  of Biological Sciences, University of Southern California, Los Angeles, CA, USA

### Contents of this file

- 1. Model validation
  - (i) Model validation: Iron
    - Figure S1
    - Table S1
  - (ii) Model validation: Oxygen
    - Figure S2
    - Figure S3
  - (iii) Model validation: California Undercurrent

<sup>\*</sup>A.L.P. and P.D. contributed equally to this work

- Figure S4
- 2. Seasonal variability of the California Undercurrent
  - Figure S5
- 3. Spatial variability of iron concentration offshore
  - Figure S6
- 1. Model validation
- 1.1. Model validation: Iron

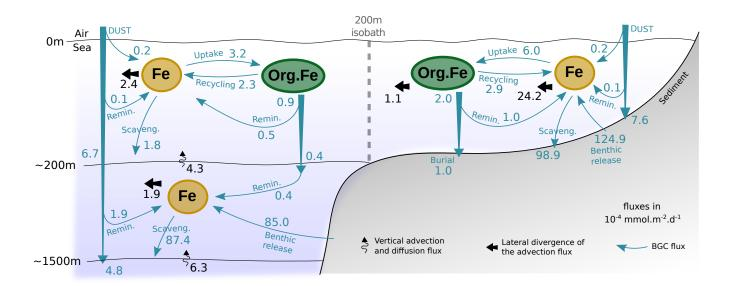


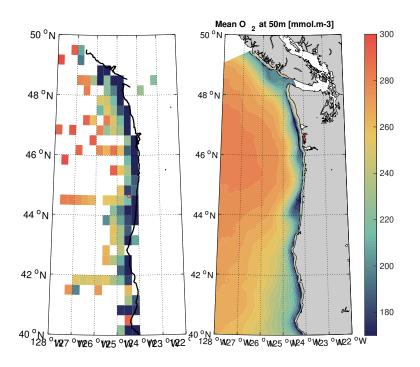
Figure S1. Budget analysis for the ocean Fe cycling along the Northern US West Coast (from Cape Mendocino to Vancouver Island) over a 9-year period from 2008-2016. Dark cyan arrows are biogeochemical fluxes; black curly arrow is vertical advection and diffusion; and black arrow is divergence of lateral advection. The boundary between coastal and open ocean areas is defined as the 200m isobath. In this figure, physical and biogeochemical terms are vertically integrated over a surface layer (0-200m) and a deep layer (200-1500m). All terms are expressed per unit area ( $10^{-4} \text{ mmol/m2/day}$ ) to facilitate the comparison of Fe cycling and transport terms between different regions of the domain. The transport terms are calculated as the divergence of horizontal and vertical fluxes, which, for vertical transport, include turbulent diffusion processes. Note that sedimentary dFe release in the offshore region occurs on the continental slope, where the average value is 727  $10^{-4} \text{ mmol/m2/d}$ . However, in order to represent a "closed" dFe budget (where sources and sinks balance), this figure reports the average terms normalized by the oceanic area extending up to 400 km offshore, thus much larger than the area of the continental slope, resulting in a lower average value.

Table S1.	Sources of our	dFe data	compilation	along with	information	on the type of Fe being
-----------	----------------	----------	-------------	------------	-------------	-------------------------

measured

measured			
Data Sources	Iron Measurement Type		
Landing and Bruland (1987)	dFe (0.3 $\mu$ m filter) and particulate Fe		
Martin and Michael Gordon (1988)	dFe (0.4 $\mu$ m filter) and particulate Fe		
Johnson et al. (2001)	dFe $(0.45\mu m \text{ filter})$		
Johnson et al. (2003)	dFe $(0.45\mu m \text{ filter})$		
Chase, van Geen, Kosro, Marra, and Wheeler (2002)	dFe (unfiltered, non acidified sample stream)		
Fitzwater et al. (2003)	Dissolvable (Fe(III) detected after seawater		
	is held at pH $\sim 3$ for 1 min.) and particulate Fe		
Firme, Rue, Weeks, Bruland, and Hutchins (2003)	dFe $(0.2\mu m \text{ filter})$		
Chase et al. $(2005)$	Dissolvable Fe: Fe species		
	passed through a $20\mu m$ filter		
	and were acidified inline to $pH 3.4$ for		
	1 minute prior to analysis		
Lohan and Bruland (2008)	dFe $(0.4\mu m \text{ filter})$		
Elrod, Johnson, Fitzwater, and Plant (2008)	dFe ( $0.5\mu m$ filter).		
	Dissolvable Fe is defined as Fe leached from		
	particles at pH 3.2		
Severmann, McManus, Berelson, and Hammond (2010)	dFe $(0.45\mu m \text{ filter})$		
King and Barbeau (2011)	dFe $(0.4\mu m \text{ filter})$		
John, Mendez, Moffett, and Adkins (2012)	dFe $(0.45\mu m \text{ filter})$		
Biller, Coale, Till, Smith, and Bruland (2013)	dFe $(0.2\mu m \text{ filter})$		
Bundy, Biller, Buck, Bruland, and Barbeau (2014)	dFe $(0.2\mu m \text{ filter})$		
Bundy et al. $(2015)$	dFe $(0.45\mu m \text{ filter})$		
Bundy, Barbeau, Carter, and Jiang (2016)	dFe $(0.2\mu m \text{ filter})$		
Hogle et al. (2018)	dFe $(0.4\mu m \text{ filter})$		
Boiteau et al. (2019)	dFe $(0.2\mu m \text{ filter})$		
Till et al. (2019)	dFe $(0.2\mu m \text{ filter})$		
Kelly et al. (2021)	dFe $(0.2\mu m \text{ filter})$		
Wong, Nishioka, Kim, and Obata (2022)	dFe $(0.2\mu m \text{ filter})$		
Abdala et al. (2022)	dFe $(0.2\mu m \text{ filter})$		

### 1.2. Model validation: Oxygen



**Figure S2.** Maps of mean oxygen at 50m retrieved from (left) in-situ observations and (right) ROMS solutions from December 1999 to November 2017. Observations were collected from various sources and gridded at 1/3 degree resolution. For the rigth panel, the (dashed line) 50 m isobath is superimposed and, for waters shallower than 50 m, the mean oxygen field at bottom is shown. Taking into account that the lower mean oxygen concentration observed on the shelf is partially due to the larger amount of oxygen measurement during summer, the mean distribution of the modeled oxygen in ROMS is overall in good agreement with observed concentration.

November 2, 2023, 5:04am

:

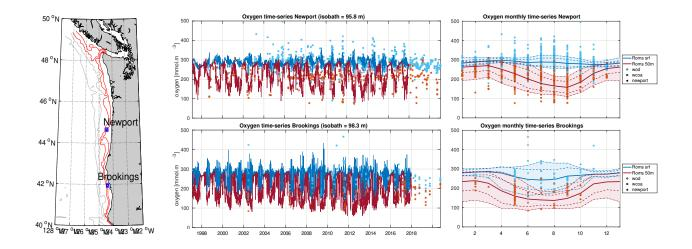


Figure S3. (Left panel) Location of the 2 geographical points selected for time-series comparisons in central and left panels. Red contours represents the 100 and 200m isobath that define the shelf and the grey contours are the 1000 and 2000 m isobath. (Central panels) Simulated (lines) and observed (dots) oxygen concentration time series at (upper) Newport and (lower) Brookings. The surface time series is displayed in blue and the 50m time series in red. For observations, each marker shape corresponds to a dataset source. We collected, compiled and merged data from the West Coast Ocean Acidification Cruises (WCOA) (Feely et al., 2016), the World Ocean Database (WOD) (Garcia et al., 2009), and the Newport hydrographic line (Risien et al., 2023). (right panels) Corresponding seasonal cycles with the (full line) mean, the (dashed line) daily rms and the (dots line) 5th and 95th percentiles of the monthly distribution. Despite an underestimation of the temporal variability evidenced by the wider spread of observations measurements, the seasonal oxygen variability is overall well reproduced.

# 1.3. Model validation: California Undercurrent

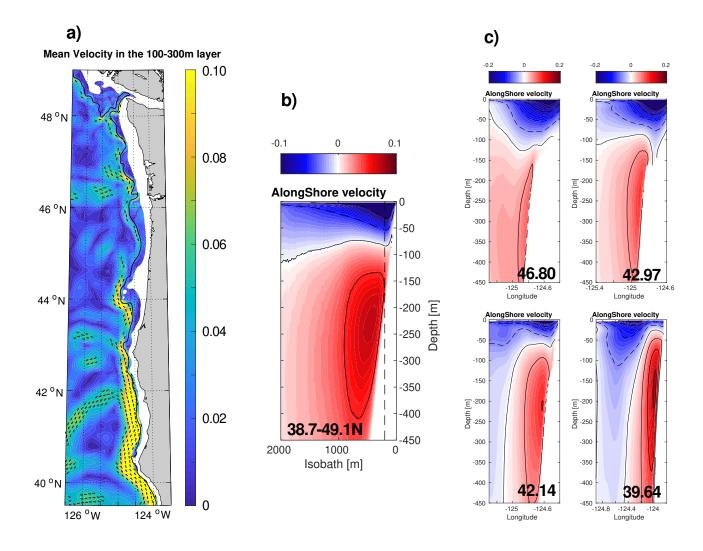
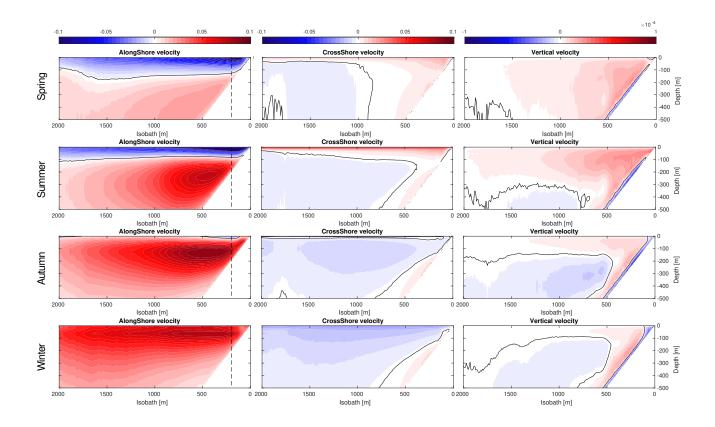
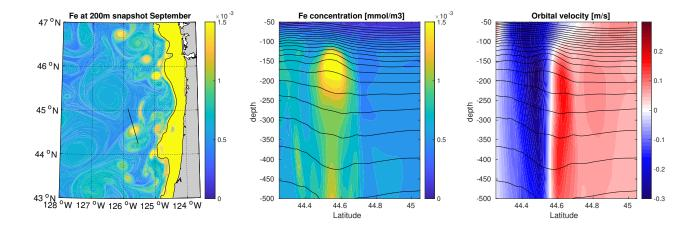


Figure S4. (a) Depth-averaged subsurface flow between 100 and 300 m in m/s. (b) Spatial mean section of alongshore flow between 38.7 and 49.1 °N, shown in an isobath/depth coordinate system. Positive verlocity are in the poleward direction. Black lines evidence velocity contours in steps of 0.05 m/s, the dashed line stand for negative alongshore velocity (or in the equatorward direction). (c) Selected sections of the alongshore flow. This figure compares the modeled CUC with the ADCP observations reported in Pierce et al. (2000). Panel a compares with figure 1, panel b with figure 3 and panel c with figure 2. Despite some differences likely related to the interannual variability of the CUC, the model velocity and position are overall within the range of the observations. Thus, the model produces a realistic CUC.



## 2. Seasonal variability of the California Undercurrent

Figure S5. Seasonal variability of the nearshore flow shown in an isobath/depth coordinate system. Velocity were projected into the alongshore (positive directed poleward), crossshore (positive directed offshore), and vertical (positive directed upward) directions. Black line evidence the zero seasonal mean motion. The CUC is evienced by the subsurface alongshore velocity maximum (right panel). It is present throughout the whole year but intensified in Autumn. The CUC-topographic interaction produces an Ekman flow in the bottom mixed layer directed offshore (central panels) and downwrad (right panel). Similar to the CUC, this bottom-confined downhill flow is active during the whole year but intensified in Autumn.



### 3. Spatial variability of iron concentration offshore

Figure S6. (a) Snapshot of the iron concentration at 200m depth in September. The black line highlights the 200m isobath and the bottom concentration is shown for depth shallower than 200m. Offshore, a significant amount of the iron released from the shelf is found in lenslike eddies characterized by a large positive iron anomaly. A crosssection (black transect on figure 1) of (b) iron and (c) velocity across one eddy evidences a subthermocline, low-stratified, and anticyclonic structure characteristic of the "Cuddies" described in Pelland et al. (2013). The large iron concentration in cuddies evidence the shelf origin of the water trapped in their cores where it undergoes mixing and stirring rates much lower than the background flow. This suggest Cuddies as a significant and effective mechanism for the iron shuttle from the shelf to remote offshore regions. This requires a closer inspection in future studies.

### References

- Abdala, Z. M., Clayton, S., Einarsson, S. V., Powell, K., Till, C. P., Coale, T. H., & Chappell, P. D. (2022). Examining ecological succession of diatoms in california current system cyclonic mesoscale eddies. *Limnology and Oceanography*, n/a(n/a). Retrieved from https://aslopubs.onlinelibrary.wiley.com/doi/abs/10.1002/lno.12224 doi: https://doi.org/10.1002/lno.12224
- Biller, D. V., Coale, T. H., Till, R. C., Smith, G. J., & Bruland, K. W. (2013). Coastal iron and nitrate distributions during the spring and summer upwelling season in the central california current upwelling regime. *Continental Shelf Research*, 66, 58-72. Retrieved from https://www.sciencedirect.com/science/article/pii/S0278434313002422 doi: https://doi.org/10.1016/j.csr.2013.07.003
- Boiteau, R. M., Till, C. P., Coale, T. H., Fitzsimmons, J. N., Bruland, K. W., & Repeta, D. J. (2019). Patterns of iron and siderophore distributions across the california current system. *Limnology and Oceanography*, 64(1), 376-389. Retrieved from https://aslopubs.onlinelibrary.wiley.com/doi/abs/10.1002/lno.11046 doi: https://doi.org/10.1002/lno.11046
- Bundy, R. M., Abdulla, H. A., Hatcher, P. G., Biller, D. V., Buck, K. N., & Barbeau, K. A. (2015). Iron-binding ligands and humic substances in the san francisco bay estuary and estuarine-influenced shelf regions of coastal california. *Marine Chemistry*, 173, 183-194. Retrieved from https://www.sciencedirect.com/science/article/pii/S0304420314002199 (SCOR WG 139: Organic Ligands A Key Control on Trace Metal Biogeochemistry in the Ocean) doi: https://doi.org/10.1016/j.marchem.2014.11.005

Bundy, R. M., Barbeau, K. A., Carter, M., & Jiang, M. (2016). Iron-binding ligands in the

southern california current system: mechanistic studies [Journal Article]. Frontiers in Marine Science, 3. Retrieved from http://www.frontiersin.org/Journal/Abstract.aspx ?s=1508&name=marine\_biogeochemistry&ART\_DOI=10.3389/fmars.2016.00027 doi: 10 .3389/fmars.2016.00027

- Bundy, R. M., Biller, D. V., Buck, K. N., Bruland, K. W., & Barbeau, K. A. (2014). Distinct pools of dissolved iron-binding ligands in the surface and benthic boundary layer of the california current. *Limnology and Oceanography*, 59(3), 769-787. Retrieved from https://aslopubs.onlinelibrary.wiley.com/doi/abs/10.4319/lo.2014 .59.3.0769 doi: https://doi.org/10.4319/lo.2014.59.3.0769
- Chase, Z., Johnson, K. S., Elrod, V. A., Plant, J. N., Fitzwater, S. E., Pickell, L., & Sakamoto, C. M. (2005). Manganese and iron distributions off central california influenced by upwelling and shelf width. *Marine Chemistry*, 95(3), 235-254. Retrieved from https://www.sciencedirect.com/science/article/pii/S0304420304002506 doi: https://doi.org/10.1016/j.marchem.2004.09.006
- Chase, Z., van Geen, A., Kosro, P. M., Marra, J., & Wheeler, P. A. (2002). Iron, nutrient, and phytoplankton distributions in oregon coastal waters. *Journal of Geophysical Research: Oceans*, 107(C10), 38-1-38-17. Retrieved from https://agupubs.onlinelibrary.wiley .com/doi/abs/10.1029/2001JC000987 doi: https://doi.org/10.1029/2001JC000987
- Elrod, V. A., Johnson, K. S., Fitzwater, S. E., & Plant, J. N. (2008). A long-term, highresolution record of surface water iron concentrations in the upwelling-driven central california region. Journal of Geophysical Research: Oceans, 113(C11). Retrieved from https:// agupubs.onlinelibrary.wiley.com/doi/abs/10.1029/2007JC004610 doi: https://doi .org/10.1029/2007JC004610

- Feely, R. A., Alin, S. R., Carter, B., Bednaršek, N., Hales, B., Chan, F., ... others (2016). Chemical and biological impacts of ocean acidification along the west coast of north america. *Estuarine*, *Coastal and Shelf Science*, 183, 260–270.
- Firme, G. F., Rue, E. L., Weeks, D. A., Bruland, K. W., & Hutchins, D. A. (2003). Spatial and temporal variability in phytoplankton iron limitation along the california coast and consequences for si, n, and c biogeochemistry. *Global Biogeochemical Cycles*, 17(1). Retrieved from https://agupubs.onlinelibrary.wiley.com/doi/abs/10.1029/ 2001GB001824 doi: https://doi.org/10.1029/2001GB001824
- Fitzwater, S. E., Johnson, K. S., Elrod, V. A., Ryan, J. P., Coletti, L. J., Tanner, S. J., ... Chavez, F. P. (2003). Iron, nutrient and phytoplankton biomass relationships in upwelled waters of the california coastal system. *Continental Shelf Research*, 23(16), 1523-1544. Retrieved from https://www.sciencedirect.com/science/article/pii/ S0278434303001481 doi: https://doi.org/10.1016/j.csr.2003.08.004
- Garcia, H., Locarnini, R., Boyer, T., Antonov, J., Baranova, O., Zweng, M., & Johnson, D. (2009). Dissolved oxygen, apparent oxygen utilization, and oxygen saturation. World ocean atlas, 3.
- Hogle, S. L., Dupont, C. L., Hopkinson, B. M., King, A. L., Buck, K. N., Roe, K. L., ...
  Barbeau, K. A. (2018). Pervasive iron limitation at subsurface chlorophyll maxima of the california current. *Proceedings of the National Academy of Sciences*, 115(52), 13300-13305. Retrieved from https://www.pnas.org/doi/abs/10.1073/pnas.1813192115
- John, S. G., Mendez, J., Moffett, J., & Adkins, J. (2012). The flux of iron and iron isotopes from san pedro basin sediments. *Geochimica et Cosmochimica Acta*, 93, 14-29. Retrieved

from https://www.sciencedirect.com/science/article/pii/S0016703712003547 doi: https://doi.org/10.1016/j.gca.2012.06.003

- Johnson, K. S., Chavez, F. P., Elrod, V. A., Fitzwater, S. E., Pennington, J. T., Buck, K. R., & Walz, P. M. (2001). The annual cycle of iron and the biological response in central california coastal waters. *Geophysical Research Letters*, 28(7), 1247-1250. Retrieved from https:// agupubs.onlinelibrary.wiley.com/doi/abs/10.1029/2000GL012433 doi: https://doi .org/10.1029/2000GL012433
- Johnson, K. S., Elrod, V. A., Fitzwater, S. E., Plant, J. N., Chavez, F. P., Tanner, S. J., ... Karl, D. M. (2003). Surface ocean-lower atmosphere interactions in the northeast pacific ocean gyre: Aerosols, iron, and the ecosystem response. *Global Biogeochemical Cycles*, 17(2). Retrieved from https://agupubs.onlinelibrary.wiley.com/doi/abs/10.1029/ 2002GB002004 doi: https://doi.org/10.1029/2002GB002004
- Kelly, R. L., Bian, X., Feakins, S. J., Fornace, K. L., Gunderson, T., Hawco, N. J., ... John,
  S. G. (2021). Delivery of metals and dissolved black carbon to the southern california coastal ocean via aerosols and floodwaters following the 2017 thomas fire. *Journal of Geophysical Research: Biogeosciences*, 126(3), e2020JG006117. Retrieved from https://agupubs.onlinelibrary.wiley.com/doi/abs/10.1029/2020JG006117 (e2020JG006117 2020JG006117) doi: https://doi.org/10.1029/2020JG006117
- King, A. L., & Barbeau, K. A. (2011). Dissolved iron and macronutrient distributions in the southern california current system. *Journal of Geophysical Research: Oceans*, 116(C3). Retrieved from https://agupubs.onlinelibrary.wiley.com/doi/ abs/10.1029/2010JC006324 doi: https://doi.org/10.1029/2010JC006324

Landing, W. M., & Bruland, K. W. (1987). The contrasting biogeochemistry of iron and

manganese in the pacific ocean. *Geochimica et Cosmochimica Acta*, 51(1), 29-43. Retrieved from https://www.sciencedirect.com/science/article/pii/0016703787900044 doi: https://doi.org/10.1016/0016-7037(87)90004-4

- Lohan, M. C., & Bruland, K. W. (2008). Elevated fe(ii) and dissolved fe in hypoxic shelf waters off oregon and washington: An enhanced source of iron to coastal upwelling regimes. *Environmental Science & Technology*, 42(17), 6462-6468. Retrieved from https://doi.org/10.1021/es800144j (PMID: 18800515) doi: 10.1021/es800144j
- Martin, J. H., & Michael Gordon, R. (1988). Northeast pacific iron distributions in relation to phytoplankton productivity [Journal Article]. Deep Sea Research Part A. Oceanographic Research Papers, 35(2), 177-196. Retrieved from http://www.sciencedirect.com/science/ article/pii/0198014988900350 doi: http://dx.doi.org/10.1016/0198-0149(88)90035-0
- Pelland, N. A., Eriksen, C. C., & Lee, C. M. (2013). Subthermocline eddies over the washington continental slope as observed by seagliders, 2003–09. *Journal of Physical Oceanography*, 43(10), 2025–2053.
- Pierce, S., Smith, R., Kosro, P., Barth, J., & Wilson, C. (2000). Continuity of the poleward undercurrent along the eastern boundary of the mid-latitude north pacific. *Deep Sea Research Part II: Topical Studies in Oceanography*, 47(5-6), 811–829.
- Risien, C. M., Cervantes, B. T., Fewings, M. R., Barth, J. A., & Kosro, P. M. (2023). A stitch in time: Combining more than two decades of mooring data from the central oregon shelf. *Data in Brief*, 48, 109041.
- Severmann, S., McManus, J., Berelson, W. M., & Hammond, D. E. (2010). The continental shelf benthic iron flux and its isotope composition [Journal Article]. *Geochimica et Cosmochimica Acta*, 74(14), 3984-4004. Retrieved from http://www.sciencedirect.com/science/

article/pii/S0016703710002073 doi: http://dx.doi.org/10.1016/j.gca.2010.04.022

- Till, C. P., Solomon, J. R., Cohen, N. R., Lampe, R. H., Marchetti, A., Coale, T. H., & Bruland, K. W. (2019). The iron limitation mosaic in the california current system: Factors governing fe availability in the shelf/near-shelf region. *Limnology and Oceanography*, 64(1), 109-123. Retrieved from https://aslopubs.onlinelibrary.wiley.com/doi/abs/10.1002/lno.11022 doi: https://doi.org/10.1002/lno.11022
- Wong, K. H., Nishioka, J., Kim, T., & Obata, H. (2022). Long-range lateral transport of dissolved manganese and iron in the subarctic pacific. *Journal of Geophysical Research:* Oceans, 127(2), e2021JC017652. Retrieved from https://agupubs.onlinelibrary.wiley..com/doi/abs/10.1029/2021JC017652 (e2021JC017652 2021JC017652) doi: https://doi.org/10.1029/2021JC017652